

Federal Transit Administration 901 Locust Street, Suite 404 Kansas City, MO 64106 816-329-3920 816-329-3921 (fax)

Federal Highway Administration 6111 SW 29th Street, Suite 100 Topeka, KS 66614-4271 785-273-2600 785-273-2620 (fax)

U.S. Department of Transportation

July 13, 2017

Catherine M. Patrick, P.E. State Transportation Engineer Kansas Department of Transportation Topeka, KS 66603

Subject: FHWA/FTA Approval of an

Amendment to the FY 2017-2020

Kansas STIP

Dear Ms. Patrick:

As requested by your July 12th, 2017 letter, the Federal Highway Administration (FHWA) and the Federal Transit Administration (FTA) have reviewed the proposed Amendment #7 to the FY 2017-2020 Kansas Statewide Transportation Improvement Program (STIP).

Based on our review, we find that this STIP Amendment is based on a statewide transportation planning process that substantially meets the requirements of 23 U.S.C. 134 and 135, 49 U.S.C. 5303 and 5304, and 23 CFR 450. We also find that the referenced revisions to the metropolitan Transportation Improvement Programs (TIP) are consistent with the metropolitan transportation plans produced by the continuing, cooperative, and comprehensive transportation process carried out by the Metropolitan Planning Organization, the Kansas Department of Transportation (KDOT), and the public transportation operators in accordance with 23 U.S.C. 134 and 49 U.S.C. 5303.

This STIP Amendment is hereby approved.

If you have any questions or need additional information, please contact Paul Foundoukis of FHWA at (785) 273-2655 or Daniel Nguyen of FTA at (816) 329-3938.

Sincerely yours,

Mokhtee Ahmad Regional Administrator

Federal Transit Administration

Richard E. Backlund, AICP **Division Administrator**

Richard & Backlur

Federal Highway Administration

Kansas
Department of Transportation
Office of the Secretary

Dwight D. Eisenhower State Office Building 700 S.W. Harrison Street Topeka, KS 66603-3745

Richard Carlson, Secretary Catherine M. Patrick, P.E., State Transportation Engineer Sam Brownback, Governor

Phone: 785-296-3285 Fax: 785-368-7415 Hearing Impaired - 711

kdot#publicinfo@ks.gov

http://www.ksdot.org

July 12, 2017

Mr. Mokhtee Ahmad Region Administrator FTA, Region VII 901 Locust St., Suite 404 Kansas City, MO 64106 Mr. Richard Backlund, AICP Division Administrator FHWA, Kansas Division 6111 SW 29th St., Suite 100 Topeka, KS 66611-2237

Dear Messrs. Ahmad and Backlund,

RE: Amendment #7 to the 2017-2020 STIP

The Kansas Department of Transportation (KDOT) has approved an amendment to the Kansas 2017-2020 Statewide Transportation Improvement Program (STIP) which includes projects within the Wichita metropolitan area, along with projects outside of the metropolitan areas. These items are enclosed for your review.

We are requesting your concurrence and approval of this amendment to the 2017-2020 STIP.

The public involvement activities conducted by the Wichita Area Metropolitan Planning Organization (WAMPO) for the Transportation Improvement Program (TIP) serve to satisfy the requirements of 23 CFR §450.324.

Please forward any questions or comments regarding projects outside the metropolitan areas to Susie Lovelady, Bureau of Program and Project Management, at (785) 296-0281; and projects within the metropolitan areas to Allison Smith, Bureau of Transportation Planning, at (785) 296-0341.

Sincerely,

Catherine M. Patrick, P.E.

State Transportation Engineer

Enclosures: 2017 July STIP Amendment List of Projects

2017 STIP Amendment Cash Flow Report

WAMPO 2017-2020 TIP Amendment Approval Request Letter and Related Document

cc: Mark Bechtel, FTA Region VII, Team Leader

Messrs. Ahmad and Backlund Page 2 July 12, 2017


Daniel Nguyen, FTA Region VII, Community Planner
Jeremiah Schuler, FTA Region VII, Community Planner
Paul Foundoukis, FHWA-KS, Community Planner
Davonna Moore, KDOT Transportation Planning
Cory Davis, KDOT Transportation Planning
Mike Spadafore, KDOT Transportation Planning
Allison Smith, KDOT Transportation Planning
Rene Hart, KDOT Transportation Planning
Tod Salfrank, KDOT Local Projects
Paul Ahlenius, KDOT Local Projects
Ingrid Horton, KDOT Local Projects
Susie Lovelady, KDOT Program and Project Management
Linda Fritton, KDOT Program and Project Management

All Dollar Amounts in \$1,000's, some totals may not sum due to rounding of dollars

Page 1

		Preliminary	Engineering	Right	of Way	Utili	ties	Const + Con	st Engineering	
		Disp	osition	Disposition		Disposition		Disposition		
Project Number	Work Type	WP Est Amount	Proj WP Obligation FFY	Total Project Est Amt						
Fund Category	Federal Agreement Number	WP Est Obligation Amount	WP Fund Pro Rata							

Allen County



X-3019-01 FLTSG
ACHSP X301901 \$201 100.00%

HSIP Future Conversion \$201 2018

\$201 2018

NHS Project: N

County: Allen Route: Total Length (Miles): 0.0 Letting Type: NEGOT

Name: UPRR & Minnesota Road 3 miles South of Moran

Location: UPRR & Minnesota Road 3 miles South of Moran

ocation: UPRR & Minnesota Road 3 miles South of Moran
Scope: Rail-Highway Signals Flashing Light Straight Post Type w/Gates

All Dollar Amounts in \$1,000's, some totals may not sum due to rounding of dollars

Kansas STIP July Amendment -as of 06-21-2017 Page 2 Preliminary Engineering Right of Way Utilities Const + Const Engineering Disposition Disposition Disposition Disposition Proj WP Obligation FFY Proj WP Obligation FFY Proj WP Obligation FFY Project Work WP Est WP Est Proj WP WP Est WP Est Total Obligation FFY Amount Amount Amount Project Est Amt Fund Federal WP Est WP Fund WP Est WP Fund WP Est WP Fund WP Est WP Fund Category Agreement Obligation Pro Rata Obligation Pro Rata Obligation Pro Rata Obligation Pro Rata Number Amount Amount Amount Amount **Anderson County** Add X-3022-01 FLTSG \$226 2018 \$226 ACHSP 100.00% HSIP Future Conversion 2018 \$226 NHS Project: N Anderson Route: Total Length (Miles): 0.0 Letting Type: NEGOT County: Name: UPRR & 1100 Road 0.5 mile East of Westphalia Location: UPRR & 1100 Road 0.5 mile East of Westphalia Rail-Highway Signals Flashing Light Straight Post Type w/Gates Scope: Add X-3023-01 FLTSG \$241 2018 \$241 100.00% HSIP Future Conversion \$241 2018 NHS Project: N Anderson Total Length (Miles): 0.0 NEGOT County: Route: Letting Type: Name: UPRR & SW Colorado Road 1.5 miles NE of Westphalia Location: UPRR & SW Colorado Road 1.5 miles NE of Westphalia Rail-Highway Signals Flashing Light Straight Post Type w/Gates Scope:

All Dollar Amounts in \$1,000's, some totals may not sum due to rounding of dollars

Kansas STIP July Amendment -as of 06-21-2017 Page 3 Preliminary Engineering Right of Way Utilities Const + Const Engineering Disposition Disposition Disposition Disposition Proj WP Obligation FFY Proj WP Obligation FFY Proj WP Obligation FFY Project Work WP Est WP Est Proj WP WP Est WP Est Total Obligation FFY Amount Amount Amount Project Est Amt Fund Federal WP Est WP Fund WP Est WP Fund WP Est WP Fund WP Est WP Fund Category Agreement Obligation Pro Rata Obligation Pro Rata Obligation Pro Rata Obligation Pro Rata Number Amount Amount Amount Amount Add X-3024-01 FLTSG \$226 \$226 2018 ACHSP X302401 \$226 100.00% HSIP Future Conversion 2018 County: Anderson Route: Total Length (Miles): 0.0 Letting Type: **NEGOT** NHS Project: N UPRR & NE 1900 Road Northeast of Garnett Name: Location: UPRR & NE 1900 Road Northeast of Garnett Rail-Highway Signals Flashing Light Straight Post Type w/Gates Scope: Add X-3025-01 FLTSG 2018 \$226 \$226 ACHSP X302501 100 00% \$226 ISIP Future Conversion 2018 Total Length (Miles): 0.0 Letting Type: **NEGOT** NHS Project: N County: Route: UPRR & NE 2250 Road 1 mile SW of Greeley Name: UPRR & NE 2250 Road 1 mile SW of Greeley Rail-Highway Signals Flashing Light Straight Post Type w/Gates Scope:

All Dollar Amounts in \$1,000's, some totals may not sum due to rounding of dollars

Kansas STIP July Amendment -as of 06-21-2017

Page 4

		Preliminary	Engineering	Right o	of Way	Utilities		Const + Con	st Engineering	
		Disp	Disposition		sition	Dispo	sition	Disp	osition	
Project Number	Work Type	WP Est Amount	Proj WP Obligation FFY	Total Project Est Amt						
Fund Category	Federal Agreement Number	WP Est Obligation Amount	WP Fund Pro Rata							

Brown County

			Orig Oo		
C-4832-01	BRRPL		\$491	2017	\$491
C0007			\$98	20.00%	
STP	C483201		\$393	80.00%	

County: Brown Route: Total Length (Miles): 0.2 Letting Type: KDOT NHS Project: N

Name: Bridge Replacement in Brown County

Location: Bridge Northeast of Fairview on Falcon Road over Mulberry Creek

Scope: Bridge Replacement

								Chg	FF	
X-2992-01	FLTSG							\$391	2017	\$391
RRS	X299201							\$391	100.00%	
County:	Brown	Route:	Total Length (Miles):	0.0	Letting Type:	NEGOT	NHS P	roject: N		
Name:	UPRR & 340t	th Street 2 miles north of	of Reserve							
Location:	UPRR & 340t	th Street 2 miles north of	of Reserve							
Scope:	Rail-Highway	Signals Flashing Light	Straight Post Type w/Gates							

All Dollar Amounts in \$1,000's, some totals may not sum due to rounding of dollars

Kansas STIP July Amendment -as of 06-21-2017

Page 5

		Preliminary	Engineering	Right	of Way	Utili	ties	Const + Con	st Engineering	
		Disp	osition	Dispo	sition	Disposition		Disp	osition	
Project Number	Work Type	WP Est Amount	Proj WP Obligation FFY	Total Project Est Amt						
Fund Category	Federal Agreement Number	WP Est Obligation Amount	WP Fund Pro Rata							

Butler County

Chg FF X-2994-01 FLTSG \$272 2017 \$272 RRP X299401 100.00%

NHS Project: N County: Route: Total Length (Miles): 0.0 Letting Type: **NEGOT**

UPRR & SW Adams Road 1.5 miles west of Towanda Name: UPRR & SW Adams Road 1.5 miles west of Towanda Rail-Highway Signals Flashing Light Straight Post Type w/Gates Scope:

All Dollar Amounts in \$1,000's, some totals may not sum due to rounding of dollars

Kansas STIP July Amendment -as of 06-21-2017 Page 6 Right of Way Preliminary Engineering Utilities Const + Const Engineering Disposition Disposition Disposition Disposition Proj WP Obligation FFY Proj WP Obligation FFY Proj WP Obligation FFY Project Work WP Est WP Est Proj WP WP Est WP Est Total Obligation FFY Amount Amount Amount Project Est Amt Fund Federal WP Est WP Fund WP Est WP Fund WP Est WP Fund WP Est WP Fund Agreement Number Category Obligation Pro Rata Obligation Pro Rata Obligation Pro Rata Obligation Pro Rata Amount Amount Amount Amount **Clay County** Add X-3015-01 FLTSG \$151 2018 \$151 ACHSP 100.00% HSIP Future Conversion 2018 \$151 NHS Project: N NEGOT Clay Route: Total Length (Miles): 0.0 Letting Type: County: Name: BNSF & Neighbor Road at Longford Location: BNSF & Neighbor Road at Longford Rail-Highway Signals Flashing Light Straight Post Type w/Gates Scope: Add X-3016-01 FLTSG \$251 2018 \$251 100.00% HSIP Future Conversion \$251 2018 Clay Total Length (Miles): 0.0 Letting Type: NEGOT NHS Project: N County: Route: Name: BNSF & 4th Road North of Longford Location: BNSF & 4th Road North of Longford Rail-Highway Signals Flashing Light Straight Post Type w/Gates Scope:

All Dollar Amounts in \$1,000's, some totals may not sum due to rounding of dollars

Kansas STIP July Amendment -as of 06-21-2017

Page 7

		Preliminary	Engineering	Right	of Way	Utili	ties	Const + Con	st Engineering	
		Disp	osition	Dispo	sition	Disposition		Disp	osition	
Project Number	Work Type	WP Est Amount	Proj WP Obligation FFY	Total Project Est Amt						
Fund Category	Federal Agreement Number	WP Est Obligation Amount	WP Fund Pro Rata							

Cloud County

Chg FF \$214 X-2976-01 FLTSG \$214 2017 X297601 100.00%

NHS Project: N County: Cloud Route: Total Length (Miles): 0.0 Letting Type: **NEGOT**

BNSF & W Ash Street at Miltonvale Name:

BNSF & W Ash Street at Miltonvale Rail-Highway Signals Flashing Light Straight Post Type w/Gates Scope:

All Dollar Amounts in \$1,000's, some totals may not sum due to rounding of dollars

Kansas STIP July Amendment -as of 06-21-2017

Page 8

		Preliminary	Engineering	Right	of Way	Utili	ties	Const + Con	st Engineering	
		Disp	osition	Dispo	sition	Disposition		Disp	osition	
Project Number	Work Type	WP Est Amount	Proj WP Obligation FFY	Total Project Est Amt						
Fund Category	Federal Agreement Number	WP Est Obligation Amount	WP Fund Pro Rata							

Cowley County

			Chg	Cost	Chg C	ost	Chg	Cost	Chg C	ost	
KA-	2057-01	BRRPL	\$526	2011	\$37	2013	\$82	2013	\$3,100	2014	\$3,744
	K		\$15	2.86%	\$37	100.00%	\$0	0.00%	\$173	5.59%	
	STP	A205701	\$511	97.13%			\$82	99.99%	\$2,926	94.40%	

County: Cowley Route: K015 Total Length (Miles): 0.0 Letting Type: KDOT NHS Project: N

Name: Replace Bridge on K-15 in Cowley County

Location: K-15: Brs #050, #051 over Little Crabb Creek located 0.55 miles and 1.75 miles north of US-166.

Scope: Bridge Replacements

									Orig i	'	
X-2920-01	FLTSG								\$211	2016	\$211
RRS	X292001								\$211	100.00%	
County:	Cowlev	Route:	Total Length (Miles):	0.0	Letting Type:	NEGOT	NHS P	roject: N			
1		& Oklahoma RR & Che	• , ,					.,			
name:	South Namsas	a Okianoma KK a Che	erry Street in winnerd								
Location:	South Kansas	& Oklahoma RR & Che	erry Street in Winfield								
Scope:	Rail-Highway	Signals Flashing Light	Straight Post Type w/Gates								

All Dollar Amounts in \$1,000's, some totals may not sum due to rounding of dollars

Kansas STIP July Amendment -as of 06-21-2017

Page 9

		Preliminary	Engineering	Right	of Way	Utili	ties	Const + Con	st Engineering	
		Disp	osition	Dispo	sition	Disposition		Disp	osition	
Project Number	Work Type	WP Est Amount	Proj WP Obligation FFY	Total Project Est Amt						
Fund Category	Federal Agreement Number	WP Est Obligation Amount	WP Fund Pro Rata							

Crawford County

			Crig Co:	51	
TE-0406-01	PEDBI		\$5,250	2017	\$5,250
TA	T040601		\$660	12.57%	
U0570			\$4,590	87.42%	

KDOT 0.9 NHS Project: County: Crawford Route: Total Length (Miles): Letting Type:

Name: Street widening & multi-use path in Pittsburg Location:

Scope:

South Rouse Ave in Pittsburg Street widening & construction of multi-use path

All Dollar Amounts in \$1,000's, some totals may not sum due to rounding of dollars

Kansas STIP July Amendment -as of 06-21-2017

Page 10

		Preliminary	Engineering	Right	of Way	Utili	ties	Const + Con	st Engineering	
		Disp	osition	Dispo	sition	Disposition		Disp	osition	
Project Number	Work Type	WP Est Amount	Proj WP Obligation FFY	Total Project Est Amt						
Fund Category	Federal Agreement Number	WP Est Obligation Amount	WP Fund Pro Rata							

Doniphan County

 C-4799-01
 SG
 \$47
 2016
 \$392
 2017
 \$439

 HSIP
 C479901
 \$47
 100.00%
 \$392
 100.00%

211.0

Total Length (Miles):

County: Doniphan Route:

Name: Signing in Doniphan County

Location: Major Collectors

Scope: Signing

Letting Type: KDOT

NHS Project: N

All Dollar Amounts in \$1,000's, some totals may not sum due to rounding of dollars

Kansas STIP July Amendment -as of 06-21-2017 Page 11 Right of Way Const + Const Engineering **Preliminary Engineering** Utilities Disposition Disposition Disposition Disposition Proj WP Obligation FFY Proj WP Obligation FFY Proj WP Obligation FFY Proj WP Obligation FFY Project Work WP Est WP Est WP Est WP Est Total Amount Amount Amount Project Est Amt Fund Federal WP Est WP Fund WP Est WP Fund WP Est WP Fund WP Est WP Fund Category Agreement Number Obligation Pro Rata Obligation Pro Rata Obligation Pro Rata Obligation Pro Rata Amount Amount Amount Amount **Edwards County** Add X-3033-01 FLTSG \$376 2018 \$376

ACHSP X303301 100.00% HSIP Future Conversion 2018 \$376 NHS Project: N County: NEGOT Edwards Route: Total Length (Miles): 0.0 Letting Type: Name: BNSF & 190th Avenue 0.5 mile East of Lewis Location: BNSF & 190th Avenue 0.5 mile East of Lewis Scope: Rail-Highway Signals Flashing Light Straight Post Type w/Gates

All Dollar Amounts in \$1,000's, some totals may not sum due to rounding of dollars

Kansas STIP July Amendment -as of 06-21-2017

Page 12

		Preliminary	Engineering	Right	of Way	Utili	ties	Const + Con	st Engineering	
		Disp	osition	Disposition		Dispo	sition	Disp	osition	
Project Number	Work Type	WP Est Amount	Proj WP Obligation FFY	Total Project Est Amt						
Fund Category	Federal Agreement Number	WP Est Obligation Amount	WP Fund Pro Rata							

Finney County

Scope: Reconstruct roadway.

		С	Chg Cost						
KA-1008-04	GRSU	\$2,985	2010						\$2,985
ACNHP	A100804								
ACNHS	A100804	\$2,388	79.99%						
K		\$597	20.00%						
NHPP Future	e Conversion	\$2,388	2022						
County:	Finney	Route:	U083 Total	al Length (Miles):	12.7	Letting Type:	NONE	NHS Project: Y	
Name:	2-Lane paven	nent reconstruct or	n US-83 in Finney	County					
Location:	US-83: From	2.5 miles north of	the Haskell/Finney	county line, north to	the bridge	over the Arkansas	River		l

	L								WOVCO	·ut	
TE-0450-01	PEDBI								\$366	2018	\$366
TA	T045001								\$246	67.23%	
U0240									\$120	32.76%	
County:	Finney	Route:	Total Length (Miles):	1.0	Letting Type:	LOCAL	NHS P	roject:			
Name:	Multi-Use Path	way in Garden City						•			
Location:	1/2 mile South	of US/50/83/400 betw	veen Third Street and Campus Dr	ive							
Scope:	Multi-Use Path										

All Dollar Amounts in \$1,000's, some totals may not sum due to rounding of dollars

Kansas STIP July Amendment -as of 06-21-2017

Page 13

Nansas	STIP July	Amenamen	L -as of 06-21-201	17						raye 13
		Preliminary	Engineering	Right	of Way	Utili	ties	Const + Cons	st Engineering	
		Disp	osition	Dispo	sition	Dispo	sition	Dispo	osition	
Project Number	Work Type	WP Est Amount	Proj WP Obligation FFY	WP Est Amount	Proj WP Obligation FFY	WP Est Amount	Proj WP Obligation FFY	WP Est Amount	Proj WP Obligation FFY	Total Project Est Amt
Fund Category	Federal Agreement Number	WP Est Obligation Amount	WP Fund Pro Rata	WP Est Obligation Amount	WP Fund Pro Rata	WP Est Obligation Amount	WP Fund Pro Rata	WP Est Obligation Amount	WP Fund Pro Rata	
								Chg	Cost	
U-0218-01	PEDBI	\$1	2017					\$274	2017	\$275
SRTS	U021801							\$47	17.01%	
TA	U021801							\$153	55.90%	
U0631		\$1	100.00%					\$74	27.07%	
County:	Finney	Route:	Total	Length (Miles):	0.0 Lettir	ng Type: KDOT	NHS P	Project:		
Name:	Sidewalk and	pedestrian improve	ments in City of Ho	lcomb						
Location: Scope:		nb (Safe Routes to sewalk and pedestria								

All Dollar Amounts in \$1,000's, some totals may not sum due to rounding of dollars

Kansas STIP July Amendment -as of 06-21-2017 Page 14 Preliminary Engineering Right of Way Utilities Const + Const Engineering Disposition Disposition Disposition Disposition Proj WP Obligation FFY Proj WP Obligation FFY Proj WP Obligation FFY Project Work WP Est WP Est Proj WP WP Est WP Est Total Obligation FFY Amount Amount Amount Project Est Amt Fund Federal WP Est WP Fund WP Est WP Fund WP Est WP Fund WP Est WP Fund Agreement Number Category Obligation Pro Rata Obligation Pro Rata Obligation Pro Rata Obligation Pro Rata Amount Amount Amount Amount **Ford County** Add X-3031-01 FLTSG \$301 2018 \$301 ACHSP 100.00% HSIP Future Conversion 2018 \$301 NHS Project: N NEGOT Ford Route: Total Length (Miles): 0.0 Letting Type: County: Name: BNSF & 127 Road 1 mile East of Spearville Location: BNSF & 127 Road 1 mile East of Spearville Rail-Highway Signals Flashing Light Straight Post Type w/Gates Scope: Add X-3032-01 FLTSG \$401 2018 \$401 100.00% HSIP Future Conversion \$401 2018 Ford Total Length (Miles): 0.0 Letting Type: NEGOT NHS Project: N County: Route: Name: BNSF & 132 Road 1 mile East of Bellefont Location: BNSF & 132 Road 1 mile East of Bellefont Rail-Highway Signals Flashing Light Straight Post Type w/Gates Scope:

All Dollar Amounts in \$1,000's, some totals may not sum due to rounding of dollars

Kansas STIP July Amendment $\ \ \text{-as of } \ 06\text{-}21\text{-}2017$

Rail-Highway Signals Flashing Light Straight Post Type w/Gates

Page 15

		Preliminary	Engineering	Right	of Way	Utili	ties	Const + Con	st Engineering	
		Disp	osition	Disposition		Dispo	sition	Disp	osition	
Project Number	Work Type	WP Est Amount	Proj WP Obligation FFY	Total Project Est Amt						
Fund Category	Federal Agreement Number	WP Est Obligation Amount	WP Fund Pro Rata							

Harvey County

Scope:

								Add		
X-3028-01	FLTSG							\$301	2018	\$301
ACHSP	X302801							\$301	100.00%	
HSIP Future	Conversion							\$301	2018	
County:	Harvey	Route:	Total Length (Miles):	0.0	Letting Type:	NEGOT	NHS Pro	oject: N		
Name:	BNSF & Golde	en Prairie Road 3 mile	es West of Halstead							
Location:	BNSF & Golde	en Prairie Road 3 mile	s West of Halstead							

All Dollar Amounts in \$1,000's, some totals may not sum due to rounding of dollars

Kansas STIP July Amendment -as of 06-21-2017

Page 16

		Preliminary	Engineering	Right	of Way	Utili	ties	Const + Con	st Engineering	
		Disp	osition	Disposition		Dispo	sition	Disp	osition	
Project Number	Work Type	WP Est Amount	Proj WP Obligation FFY	Total Project Est Amt						
Fund Category	Federal Agreement Number	WP Est Obligation Amount	WP Fund Pro Rata							

Lyon County

Chg FF X-2981-01 FLTSG \$216 2017 \$216 RRS X298101 100.00%

NHS Project: N County: Lyon Route: Total Length (Miles): 0.0 Letting Type: **NEGOT**

BNSF & CR 200 3 miles NE of Emporia Name:

BNSF & CR 200 3 miles NE of Emporia Rail-Highway Signals Flashing Light Straight Post Type w/Gates Scope:

All Dollar Amounts in \$1,000's, some totals may not sum due to rounding of dollars

Page 17

Preliminary Engineering Right of Way Utilities Const + Const Engineering Disposition Disposition Disposition Project Work WP Est Proj WP WP Est Proj WP WP Est Proj WP To WP

Proj WP Obligation FFY Proj WP Obligation FFY Proj WP Obligation FFY Proj WP Obligation FFY Project Work WP Est WP Est WP Est WP Est Total Amount Amount Amount Project Est Amt Fund Federal WP Est WP Fund WP Est WP Fund WP Est WP Fund WP Est WP Fund Category Agreement Number Obligation Pro Rata Obligation Pro Rata Obligation Pro Rata Obligation Pro Rata Amount Amount Amount Amount

Marion County

Add X-3027-01 FLTSG \$601 2018 \$601 ACHSP 100.00% HSIP Future Conversion 2018 \$601 NHS Project: N NEGOT Marion Route: Total Length (Miles): 0.0 Letting Type: County: Name: BNSF & Olive Street in Peabody

Location: BNSF & Olive Street in Peabody

Scope: Rail-Highway Signals Flashing Light Straight Post Type w/Gates

Kansas STIP July Amendment -as of 06-21-2017

All Dollar Amounts in \$1,000's, some totals may not sum due to rounding of dollars

Kansas STIP July Amendment -as of 06-21-2017 Page 18 Preliminary Engineering Right of Way Utilities Const + Const Engineering Disposition Disposition Disposition Disposition Proj WP Obligation FFY Proj WP Obligation FFY Proj WP Obligation FFY Project Work WP Est WP Est Proj WP WP Est WP Est Total Obligation FFY Amount Amount Amount Project Est Amt Fund Federal WP Est WP Fund WP Est WP Fund WP Est WP Fund WP Est WP Fund Category Agreement Obligation Pro Rata Obligation Pro Rata Obligation Pro Rata Obligation Pro Rata Number Amount Amount Amount Amount **Meade County** Add X-3013-01 FLTSG \$306 2018 \$306 ACHSP 100.00% HSIP Future Conversion 2018 \$306 NHS Project: N NEGOT Meade Route: Total Length (Miles): 0.0 Letting Type: County: Name: UPRR & 7 Road 2 miles NE of Plains Location: UPRR & 7 Road 2 miles NE of Plains Rail-Highway Signals Flashing Light Straight Post Type w/Gates Scope: Add X-3014-01 FLTSG \$306 2018 \$306 100.00% HSIP Future Conversion \$306 2018 NHS Project: N Meade Total Length (Miles): 0.0 Letting Type: NEGOT County: Route: Name: UPRR & 8 Road 3 miles NE of Plains Location: UPRR & 8 Road 3 miles NE of Plains Rail-Highway Signals Flashing Light Straight Post Type w/Gates Scope:

All Dollar Amounts in \$1,000's, some totals may not sum due to rounding of dollars

Kansas STIP July Amendment -as of 06-21-2017

Page 19

		Preliminary	Engineering	Right	of Way	Utili	ties	Const + Con	st Engineering	
		Disp	osition	Disposition		Dispo	sition	Disp	osition	
Project Number	Work Type	WP Est Amount	Proj WP Obligation FFY	Total Project Est Amt						
Fund Category	Federal Agreement Number	WP Est Obligation Amount	WP Fund Pro Rata							

Montgomery County

Chg FF KA-4052-01 \$1,234 \$1,234 2017 ACNHP A405201 \$700 56.71% NHPP Future Conversion \$700 2019 U0360 \$534 43.28% County: Montgomery Route: U075 Total Length (Miles): 0.1 Letting Type: KDOT NHS Project: Y

Name: Geometric Improvement on US-75 in Independence

Location: Independence: US-75/160 at Peter Pan Rd Intersection

Scope: Intersection Improvement


All Dollar Amounts in \$1,000's, some totals may not sum due to rounding of dollars

Kansas STIP July Amendment -as of 06-21-2017

Page 20

		Preliminary	Engineering	Right o	of Way	Utili	ties	Const + Con	st Engineering	
		Disp	osition	Disposition		Dispo	sition	Disp	osition	
Project Number	Work Type	WP Est Amount	Proj WP Obligation FFY	Total Project Est Amt						
Fund Category	Federal Agreement Number	WP Est Obligation Amount	WP Fund Pro Rata							

Morris County




All Dollar Amounts in \$1,000's, some totals may not sum due to rounding of dollars

Kansas STIP July Amendment -as of 06-21-2017

Page 21

		Preliminary	Engineering	Right o	of Way	Utili	ties	Const + Con	st Engineering	
		Disp	osition	Disposition		Dispo	sition	Disp	osition	
Project Number	Work Type	WP Est Amount	Proj WP Obligation FFY	Total Project Est Amt						
Fund Category	Federal Agreement Number	WP Est Obligation Amount	WP Fund Pro Rata							

Osage County



BNSF & Jordan Road north of Carbondale

Scope: Rail-Highway Signals Flashing Light Straight Post Type w/Gates

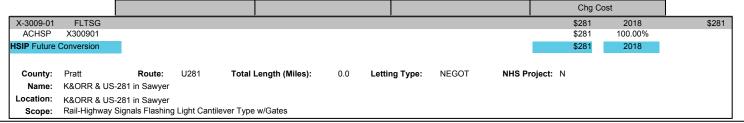
All Dollar Amounts in \$1,000's, some totals may not sum due to rounding of dollars

Kansas STIP July Amendment -as of 06-21-2017

Page 22

		Preliminary	Engineering	Right	of Way	Utili	ties	Const + Con	st Engineering	
		Disp	osition	Disposition		Dispo	sition	Disp	osition	
Project Number	Work Type	WP Est Amount	Proj WP Obligation FFY	Total Project Est Amt						
Fund Category	Federal Agreement Number	WP Est Obligation Amount	WP Fund Pro Rata							

Pratt County



All Dollar Amounts in \$1,000's, some totals may not sum due to rounding of dollars

Kansas STIP July Amendment -as of 06-21-2017 Page 23 Preliminary Engineering Right of Way Utilities Const + Const Engineering Disposition Disposition Disposition Disposition Proj WP Obligation FFY Proj WP Obligation FFY Proj WP Obligation FFY Project Work WP Est WP Est Proj WP WP Est WP Est Total Obligation FFY Amount Amount Amount Project Est Amt Fund Federal WP Est WP Fund WP Est WP Fund WP Est WP Fund WP Est WP Fund Category Agreement Obligation Pro Rata Obligation Pro Rata Obligation Pro Rata Obligation Pro Rata Number Amount Amount Amount Amount Reno County Chg Cost KA-4048-01 INTER \$98 2017 ACNHP \$65 66.02% 16.50% Κ \$16 NHPP Future Conversion \$65 2019 \$17 17.46% U0350 County: Reno Route: K061 Total Length (Miles): 0.1 Letting Type: **KDOT** NHS Project: Y Intersection improvement in Hutchinson Name: Location: Hutchinson: K-61 and 4th Avenue Intersection Scope: Intersection Improvement Move Out TE-0447-01 PEDBI \$642 2018 \$642 TΑ \$187 29.08% U0350 KDOT County: Reno Route: Total Length (Miles): 1.0 Letting Type: NHS Project: N Multi-Use Trail in the City of Hutchinson Name: Location: State Fair Road and 23rd Avenue from Main to Severance Multi-Use Trail Scope:

All Dollar Amounts in \$1,000's, some totals may not sum due to rounding of dollars

Kansas STIP July Amendment -as of 06-21-2017 Page 24 Preliminary Engineering Right of Way Utilities Const + Const Engineering Disposition Disposition Disposition Disposition Proj WP Obligation FFY Proj WP Obligation FFY Proj WP Obligation FFY Project Work WP Est WP Est Proj WP WP Est WP Est Total Obligation FFY Amount Amount Amount Project Est Amt Fund Federal WP Est WP Fund WP Est WP Fund WP Est WP Fund WP Est WP Fund Category Agreement Obligation Pro Rata Obligation Pro Rata Obligation Pro Rata Obligation Pro Rata Number Amount Amount Amount Amount Add FLTSG \$301 X-3029-01 \$301 2018 ACHSP X302901 \$301 100.00% HSIP Future Conversion 2018 County: Route: Total Length (Miles): 0.0 Letting Type: **NEGOT** NHS Project: N BNSF & Kent Road 3 miles East of Hutchinson Name: Location: BNSF & Kent Road 3 miles East of Hutchinson Rail-Highway Signals Flashing Light Straight Post Type w/Gates Scope: Add X-3030-01 FLTSG 2018 \$321 \$321 ACHSP X303001 100 00% \$321 ISIP Future Conversion 2018 Total Length (Miles): 0.0 Letting Type: **NEGOT** NHS Project: N County: Route: BNSF & Salem Road 3 miles West of Partridge Name: BNSF & Salem Road 3 miles West of Partridge Rail-Highway Signals Flashing Light Straight Post Type w/Gates Scope:

All Dollar Amounts in \$1,000's, some totals may not sum due to rounding of dollars

Kansas STIP July Amendment $\ \ \text{-as of } \ 06\text{-}21\text{-}2017$

Page 25

		Preliminary	Engineering	Right o	of Way	Utili	ties	Const + Con	st Engineering	
		Disp	osition	Disposition		Dispo	sition	Disp	osition	
Project Number	Work Type	WP Est Amount	Proj WP Obligation FFY	Total Project Est Amt						
Fund Category	Federal Agreement Number	WP Est Obligation Amount	WP Fund Pro Rata							

Seward County

									Chg Co	ost	
KA-3054-01	INTER	\$153	2017						\$2,070	2017	\$2,223
ACNHP	A305401								\$800	38.64%	
NHPP Future	Conversion								\$800	2019	
U0440		\$153	100.00%						\$1,270	61.35%	
County:	Seward	Route: U	054 Tota	l Length (Miles):	0.0	Letting Type:	KDOT	NHS Pr	oject: Y		
Name:	Intersection imp	provements in Libe	ral								
Location:	Intersection of	JS-54 and Clay St	reet								
Scope:	Intersection imp	provements									

All Dollar Amounts in \$1,000's, some totals may not sum due to rounding of dollars

Kansas STIP July Amendment -as of 06-21-2017 Page 26 Preliminary Engineering Right of Way Utilities Const + Const Engineering Disposition Disposition Disposition Disposition Proj WP Obligation FFY Proj WP Obligation FFY Proj WP Obligation FFY Project Work WP Est WP Est Proj WP WP Est WP Est Total Obligation FFY Amount Amount Amount Project Est Amt Fund Federal WP Est WP Fund WP Est WP Fund WP Est WP Fund WP Est WP Fund Category Agreement Obligation Pro Rata Obligation Pro Rata Obligation Pro Rata Obligation Pro Rata Number Amount Amount Amount Amount **Stafford County** Add X-3034-01 \$376 2018 \$376 ACHSP X303401 100.00% HSIP Future Conversion 2018 \$376 NHS Project: N Stafford Route: Total Length (Miles): 0.0 Letting Type: NEGOT County: Name: BNSF & 90th Avenue 0.5 mile East of Stafford Location: BNSF & 90th Avenue 0.5 mile East of Stafford Rail-Highway Signals Flashing Light Straight Post Type w/Gates Scope: Add X-3035-01 FLTSG \$301 2018 \$301 100.00% HSIP Future Conversion \$301 2018 NHS Project: N Stafford Total Length (Miles): 0.0 Letting Type: NEGOT County: Route: Name: BNSF & 40th Avenue 3 miles Southwest of St. John Location: BNSF & 40th Avenue 3 miles Southwest of St. John Rail-Highway Signals Flashing Light Straight Post Type w/Gates Scope:


All Dollar Amounts in \$1,000's, some totals may not sum due to rounding of dollars

Kansas STIP July Amendment -as of 06-21-2017

Page 27

	Preliminary Engineering		Right o	of Way	Utili	ties	Const + Con			
	Disposition		Disposition		Disposition		Disposition			
Project Number	Work Type	WP Est Amount	Proj WP Obligation FFY	WP Est Proj WP Amount Obligation FFY		WP Est Proj WP Amount Obligation FFY		WP Est Proj WP Amount Obligation FFY		Total Project Est Amt
Fund Category	Federal Agreement Number	WP Est Obligation Amount	WP Fund Pro Rata	WP Est Obligation Amount	WP Fund Pro Rata	WP Est Obligation Amount	WP Fund Pro Rata	WP Est Obligation Amount	WP Fund Pro Rata	

Wilson County




All Dollar Amounts in \$1,000's, some totals may not sum due to rounding of dollars

Kansas STIP July Amendment -as of 06-21-2017

Page 28

	Preliminary Engineering		Right o	of Way	Utili	ties	Const + Con			
	Disposition		Disposition		Disposition		Disposition			
Project Number	Work Type	WP Est Amount	Proj WP Obligation FFY	WP Est Proj WP Amount Obligation FFY		WP Est Proj WP Amount Obligation FFY		WP Est Proj WP Amount Obligation FFY		Total Project Est Amt
Fund Category	Federal Agreement Number	WP Est Obligation Amount	WP Fund Pro Rata	WP Est Obligation Amount	WP Fund Pro Rata	WP Est Obligation Amount	WP Fund Pro Rata	WP Est Obligation Amount	WP Fund Pro Rata	

Woodson County



All Dollar Amounts in \$1,000's, some totals may not sum due to rounding of dollars

Kansas STIP July Amendment -as of 06-21-2017 Page 29 Preliminary Engineering Right of Way Utilities Const + Const Engineering Disposition Disposition Disposition Disposition Proj WP Obligation FFY Project Work WP Est Proj WP WP Est Proj WP WP Est Proj WP WP Est Total Obligation FFY Obligation FFY Obligation FFY Amount Amount Amount Project Est Amt Fund Federal WP Est WP Fund WP Est WP Fund WP Est WP Fund WP Est WP Fund Category Agreement Obligation Pro Rata Obligation Pro Rata Obligation Pro Rata Obligation Pro Rata Number Amount Amount Amount Amount **Statewide County** Add C-4505-17 BR \$8,600 2017 \$8,600 STP C450517 \$8,600 100.00% County: Statewide Route: Total Length (Miles): 0.0 Letting Type: NONE NHS Project: N Statewide Local Bridge Load Rating Program Name: Location: Statewide Scope: Local Bridge Load Rating Program Chg Cost STUDY \$300 \$300 C-4855-17 2017 HSIP C485517 \$300 100.00% Route: Total Length (Miles): 0.0 NONE NHS Project: County: Statewide Letting Type: TEAP Consultants Name: Location: Statewide Traffic Engineering Studies for LPA's Scope: K-2686-19 SPECL \$175 2018 \$175 DBE K268618 \$175 100.00% 0.0 Letting Type: NONE NHS Project: N Statewide Total Length (Miles): County: Route: Name: Disadvantaged Business Enterprise Program Location: Statewide Calendar Year 2019 Scope: Statewide Support Services

All Dollar Amounts in \$1,000's, some totals may not sum due to rounding of dollars

Kansas STIP July Amendment -as of 06-21-2017 Page 30 Preliminary Engineering Right of Way Utilities Const + Const Engineering Disposition Disposition Disposition Disposition Proj WP Obligation FFY Project Work WP Est Proj WP WP Est Proj WP WP Est Proj WP WP Est Total Obligation FFY Obligation FFY Amount Obligation FFY Amount Amount Project Est Amt Fund Federal WP Est WP Fund WP Est WP Fund WP Est WP Fund WP Est WP Fund Category Agreement Obligation Pro Rata Obligation Pro Rata Obligation Pro Rata Obligation Pro Rata Number Amount Amount Amount Amount Add \$45 K-9807-18 SHHWP \$40 2017 2017 \$5 \$40 100.00% \$5 100.00% NONE Total Length (Miles): 0.0 Letting Type: NHS Project: N Statewide County: Route: Administration of the Scenic Byway Program FY 2017 Name: Location: Statewide - Scenic Byway Program FY 2017 Administration of the Scenic Byway Program Scope: Chg Cost KA-0431-17 PAVMK \$8,200 \$8,200 A043117 \$8,200 100.00% HSIP Statewide Route: Total Length (Miles): 0.0 Letting Type: NONE NHS Project: N County: Pavement Marking Projects Name: Location: Statewide Identify pavement marking projects for fiscal year 2017 Scope: Add SPECL \$175 KA-1169-19 \$175 2019 OJT A116919 \$150 85.71% STP A116919 14.28% \$25 Total Length (Miles): 0.0 NONE NHS Project: N County: Statewide Route: Letting Type:

Name:

Location:

Scope:

Annual Training for Women & Minorities

Central Kansas: for Calendar Year 2019

7-week skill training sessions for women and minorities in highway construction

All Dollar Amounts in \$1,000's, some totals may not sum due to rounding of dollars

Kansas STIP July Amendment -as of 06-21-2017 Page 31 Preliminary Engineering Right of Way Utilities Const + Const Engineering Disposition Disposition Disposition Disposition Project Work WP Est Proj WP WP Est Proj WP WP Est Proj WP WP Est Proj WP Total Obligation FFY Amount Obligation FFY Obligation FFY Amount Amount Obligation FFY Project Est Amt Fund Federal WP Est WP Fund WP Est WP Fund WP Est WP Fund WP Est WP Fund Category Agreement Obligation Pro Rata Obligation Pro Rata Obligation Pro Rata Obligation Pro Rata Number Amount Amount Amount Amount SPECL \$130 KA-1661-19 \$130 2019 OJT A166119 \$130 100.00% Statewide Total Length (Miles): 0.0 Letting Type: NONE NHS Project: N County: Route: 2019 Summer Transportation Institute Program Name: Location: 2019 Summer Transportation Institute Program for students in Kansas Student education concerning transportation related careers Scope: KA-3071-01 SHHWP \$163 SB A307101 \$163 100.00% Total Length (Miles): 0.0 Letting Type: NONE NHS Project: County: Statewide Route: KS Byways Statewide Bicycle/Pedestrian Strategic Plan Name: Kansas Byways Statewide Bicycle/Pedestrian Strategic Plan (SB-2012-KS-56979) Location: Develop a strategic plan to guide Kansas toward the feasibility of accommodating bicyclists and pedestrians with safe facilities while traveling our Byways. Scope: Chg Cost \$250 KA-3275-01 SPECL \$250 2013 HSIP A327501 \$225 90.00% STATE 10.00% \$25 Total Length (Miles): 0.0 NONE NHS Project: County: Statewide Route: Letting Type: Name: Roadway data inventories Location: Statewide Compile roadway data inventories Scope:

All Dollar Amounts in \$1,000's, some totals may not sum due to rounding of dollars

Kansas STIP July Amendment -as of 06-21-2017

Page 32

		Preliminary	/ Engineering	Right of Way		Utili	ties	Const + Con		
		Disposition		Disposition		Disposition		Disposition		
Project Number	Work Type	WP Est Amount	Proj WP Obligation FFY	Total Project Est Amt						
Fund Category	Federal Agreement Number	WP Est Obligation Amount	WP Fund Pro Rata							
		Add								

KA-4130-19 SPECL \$15 2019 \$15 STP A413019 \$15 100.00%

County: Statewide Route: Total Length (Miles): 0.0 Letting Type: NONE NHS Project:

Name: Mentoring a Girl in Construction - Fed Fiscal Year 2019

Systems development and implementation

Location: Northeast Kansas

Scope:

Scope: Event for high school girls to learn about construction and various modes of transportation.

		Crig Scope	and Cost						'	ong Scope a	ina Cost	
KA-4235-01	SPECL	\$6,911	2017							\$23,125	2017	\$30,036
HSIP	A423501	\$1,370	19.82%									
HTDG	A423501	\$1,875	27.12%							\$23,125	100.00%	
OTHER		\$3,666	53.04%									
County:	Statewide	Route:	Total	Length (Miles):	0.0	Letting Type:	NONE	NHS P	roject:			
Name:	Regional Truc	Regional Truck Parking Information Management System										
Location:	Various rest area locations in the States of Kansas, Indiana, Iowa, Kentucky, Michigan, Minnesota, Ohio and Wisconsin											
Scope:	Systems deve	elopment and impleme	ntation of a region	nal Truck Parking	nformation	Management Syst	em (TPIMS).					

Cancel Cancel KA-4235-15 \$0 SPECL Total Length (Miles): 0.0 Letting Type: NONE NHS Project: N County: Statewide Route: Regional Truck Parking Information Management System Name: Various rest area locations in the State of Kansas

All Dollar Amounts in \$1,000's, some totals may not sum due to rounding of dollars

Kansas STIP July Amendment -as of 06-21-2017

Page 33

		Preliminary	Preliminary Engineering		Right of Way		ties	Const + Cons		
		Dispo	osition	Dispo	Disposition		sition	Disp		
Project Number	Work Type	WP Est Amount	Proj WP Obligation FFY	Total Project Est Amt						
Fund Category	Federal Agreement Number	WP Est Obligation Amount	WP Fund Pro Rata							
		Chg Scope and Cost						Chg Scope	and Cost	
KA-4235-25	SPECL	\$275	2017					\$3,948	2017	\$4,224
HSIP	A423525	\$275	100.00%					\$3,948	100.00%	

County: Statewide Route: Total Length (Miles): 0.0 Letting Type: NONE NHS Project: N

Name: Regional Truck Parking Information Management System

Location: Various rest area locations in the State of Kansas

Scope:

Scope: Systems development and implementation of a regional Truck Parking Information Management System (TPIMS).

Review of Safety Improvements for Fiscal Year 2018 Federal Aid 1R Projects

		Ad								
KA-4593-01	STUDY	\$200	2017							\$200
ACSTP	A459301	\$200	100.00%							
STP Future C	Conversion	\$200	2018							
County:	Statewide	Route:	Tota	l Length (Miles):	0.0	Letting Type	: NONE	NHS P	roject:	
Name:	Review FY 2018 Federal Aid 1R Safety Improvements									
Location:	Statewide									

STIP Amendment Disposition Key

Diamaritian	Deficition
Disposition	Definition Carlos Annual Carlos Carlo
Add	The project/project phase is being added to the current year of the STIP.
Add AC	The state has elected to use the funding mechanism of 'Advance Construction' on the project/project phase.
Add FF	Federal Funds are being added to the project/project phase.
Cancel	The project/project phase has been cancelled.
Cnvrt AC Chg AC Cnvrt Yr	A project/project phase that was funded using the advance construction mechanism is being converted from Advance Construction to federal funding. In this way the project/project phase becomes eligible for reimbursement with federal funds. A project/project phase funded using the advance construction mechanism has had a change in the anticipated conversion year to federal funding.
Chg Cost	The project/project phase estimate/cost is being revised.
Chg Cost and FF	The project/project phase estimate/cost has changed and the associated funding on the project has changed. (For example, there may have been a maximum federal participation on the project so the State percentage may have increased with the change in cost. etc).
Chg Dscrp	The project location description has undergone revision or is being corrected.
Chg FA Num	The federal aid project number has changed or is being corrected.
Chg FF	The federal funding on the project/project phase has changed in some manner.
Chg Project Num	The state project number has changed or is being corrected.
Chg Scope	The project scope has been revised or corrected.
Chg Scope and Cost	The project scope has been revised and the project/ project phase cost has changed.
Chg WP	The disposition is for any change to a work phase other than Cancel.
Move In	The project/ project phase is moving into the current federal fiscal year of the STIP from another year.
Move Out	The project /project phase is moving out of the current Fiscal Year of the STIP.
Remove FF	Federal funding has been removed from project phase(s).

KDOT Cash-Flow Worksheet

as of December 2016

KDOT - All Agency Funds

(\$000)	2017	2018	2019	2020	2017-2020
BEGINNING BALANCE	610,730	344,148	219,418	238,206	
Resources					
Motor Fuel Taxes	448,675	449,155	453,135	453,615	1,804,580
Sales & Compensating Tax	504,902	509,719	514,535	523,537	2,052,693
Registration Fees	204,000	204,500	204,500	204,500	817,500
Drivers Licenses Fees	7,787	7,787	7,787	7,787	31,148
Special Vehicle Permits	2,278	2,278	2,278	2,278	9,112
Interest on Funds	4,161	4,226	1,755	1,979	12,121
Misc. Revenues	12,196	11,666	10,316	8,360	42,538
Transfers:	22,313	1,279	1,279	1,279	26,150
Motor Carrier Property Tax	-	-	-	-	-
Transfers Out	(504,776)	(526,593)	(531,410)	(240,784)	(1,803,563)
Subtotal	701,536	664,017	664,175	962,551	2,992,279
Federal and Local Construction Reimbursemen	.				
Federal Reimbursement - SHF	295,594	275,839	283,320	291,492	1,146,245
Local Construction - Federal	47,744	65,441	68,777	66,786	248,748
Local Construction - Local	15,489	25,211	26,355	18,611	85,666
Miscellaneous Federal Aid	37,191	36,136	36,553	35,907	145,787
Subtotal Federal & Local	396,018	402,627	415,005	412,796	1,626,446
5 40000 M 1 4 400 M 20 20 M		.02,027	.10,000	,,,,	1,020,110
Total before Bonding	1,097,554	1,066,644	1,079,180	1,375,347	4,618,725
Bond Sales (par)	_	_	_	_	_
Issue Costs/Premium/Discount/Acc Int.	_	_	_		_
Net from Bond Sales:	_	-	-	-	
Net TRF Loan Transactions	5,411	4,815	3,038	2,698	15,962
TOTAL RECEIPTS	1,102,965	1,071,459	1,082,218	1,378,045	4,634,687
AVAILABLE RESOURCES	1,713,695	1,415,607	1,301,636	1,616,251	

The following revenue estimates are currently being used:

⁻November 2016 State Consensus Revenue Estimating Group

⁻November 2016 Highway Revenue Estimating Group

⁻Debt Service updated September 2016

KDOT Cash-Flow Worksheet

as of December 2016

EXPENDITURES:	2017	2018	2019	2020	2017-2020
Maintenance	136,606	136,330	139,861	143,357	556,154
Construction					
Preservation	288,551	162,788	106,900	305,806	864,045
Modernization	25,685	31,456	7,824	4,638	69,603
Expansion & Enhancements	219,494	153,438	103,051	51,636	527,619
CE & PE	90,864	90,925	89,790	89,948	361,527
Total Construction	624,594	438,607	307,565	452,028	1,822,794
Modes					
Aviation	9,196	6,477	5,520	5,183	26,376
Public Transit	37,179	36,794	36,988	36,988	147,949
Rail	14,412	9,324	7,570	6,983	38,289
Total Modes	60,787	52,595	50,078	49,154	212,614
Local Support	150.004	151 040	150 207	150 540	606.077
SC&CHF	150,894	151,048	152,387	152,548	606,877
Local Federal Aid Projects	50,394	67,893	72,737	68,556	259,580
Local Partnership Programs	62,824	73,025	61,549	54,341	251,739
City Connecting Links	3,360	3,360	3,360	3,360	13,440
Agency Operations	7,084	7,044	7,166	7,346	28,640
Other Total Local Support	14,394 288,950	7,274 309,644	6,020 303,219	6,002 292,153	33,690 1,193,966
Total Local Support	288,930	309,044	303,219	292,133	1,193,900
Administration & Transportation Planning	55,447	56,849	56,706	58,099	227,101
Buildings	8,268	9,944	10,301	10,559	39,072
Total	63,715	66,793	67,007	68,658	266,173
1000	05,715	00,775	07,007	00,050	200,175
TOTAL before Debt Service	1,174,652	1,003,969	867,730	1,005,350	4,051,701
Debt Service	194,895	192,220	195,700	187,209	770,024
TOTAL EXPENDITURES	1,369,547	1,196,189	1,063,430	1,192,559	4,821,725
TOTAL EXIENDITURES	1,309,347	1,190,109	1,005,450	1,192,339	4,021,723
ENDING BALANCE	344,148	219,418	238,206	423,692	
Minimum Ending Balance Requirement	272,132	277,172	292,119	287,562	
AVAILABLE ENDING FUND BALANCE:	72,016	(57,754)	(53,913)	136,130	
					Total
	2017	2018	2019	2020	FY 2017-2020

Required Ending Balances reflect:

- 1. Amounts required to satisfy bond debt service requirements.
- 2. Funds allocated by statute for distribution to specific programs.
- 3. An amount necessary to provide for orderly payment of agency bills.



July 11, 2017

Cory Davis
Bureau of Transportation Planning
Kansas Department of Transportation
700 SW Harrison Street
Topeka, KS 66603-3754

RE: WAMPO 2017 Transportation Improvement Program (TIP) Special Amendment

Dear Mr. Davis,

The WAMPO Transportation Policy Body (TPB) approved the WAMPO 2017 Transportation Improvement Program (TIP) Special Amendment at its July 11, 2017 meeting. The purpose of the Special Amendment is to incorporate a single new listing, the Planning Walkable Places Program, into the TIP.

WAMPO's Public Involvement Plan requires that a proposed TIP Amendment be released for public review and comment prior to adoption. The public comment period was open for one month, and the full text of all comments received has been included in this mailing.

The Amendment is fiscally constrained and includes financial reporting.

Since the WAMPO TIP is incorporated by reference, without modification, into the Statewide Transportation Improvement Program (STIP), the WAMPO TIP represents the most current listing of projects within the boundaries of the Wichita, Kansas metropolitan planning area. Please take the necessary steps to amend the STIP to include WAMPO's 2017 TIP Special Amendment.

The WAMPO TIP project listing may be found at https://projecttracker.wampo.org/.

Sincerely,

Jason O'Brien Senior Planner, TIP Manager

cc: Paul Foundoukis, FHWA
David Martin, KDOT
Chrystal Madrid, KDOT

AFFECTED PROJECTS

Amendment 17-02.1 WAMPO
Transportation Improvement Program Fiscal Year 2017-2019

1 Projects Listed

P-17-03	(Ver 1) 17-02.1							FEDER/
Title: Planning	Walkable Places Program							
Lead Agency: \	WAMPO	Co	ontact(s): Jason (Brien WAMPO	(316)352-4861	jaobrien@wichita	a.gov	
cope: WAN	IPO oversees small walkability-focused plann	ing projects in the	e region					
nfaltion Assump	otions: 4%		· ·					
	Source: Year-end balance funds							
	Planning & Outreach Project T	vne.			Bike/Ped: Y	,	KDOT ID	: (N-067-17)
-		ypc.			Diken cu.		NDOT ID	(14-007-17)
County: Butler	County, Sedgwic Limits: MPO Area							
Datioi	County, Cougino							
FED F	37 8	IMP	PE	ROW	CON	CE	OP	TOTAL
	FY Revenue Source	IMP \$332,816	PE \$0	ROW \$0	CON \$0	CE \$0	OP \$0	TOTAL \$332,816
FED F	FY Revenue Source	****		-				-
FED F 2017	FY Revenue Source Local MPO-STP	\$332,816	\$0	\$0	\$0	\$0	\$0	\$332,816
FED F 2017 2017	FY Revenue Source Local MPO-STP	\$332,816 \$1,043,265	\$0 \$0	\$0 \$0	\$0 \$0	\$0 \$0	\$0 \$0	\$332,816 \$1,043,265

WAMPO Project ListingPrinted on Thursday, July 6, 2017

Page 1 of 2

Amendment 17-02.1				
Transportation Im	provement Program	Fiscal Y	'ear 2017-201	9

1 Projects Listed

WAMPO Project ListingPrinted on Thursday, July 6, 2017

Page 2 of 2



2017 TIP SPECIAL AMENDMENT PUBLIC INVOLVEMENT

Wampo's Public Participation Process requires that a TIP Amendment be available for public review and comment for 30 days. The 2017 TIP Special Amendment was available for comment from June 9 – July 10, 2017.

The following announcement was emailed to our Public Involvement distribution list:



June 9, 2017

Special TIP Amendment Notice,

As you may be aware, on May 9th the WAMPO Transportation Policy Body (TPB) approved the new Planning Walkable Places Program. The approved grant program is designed for non-construction, non-engineering planning projects with walkability as a primary focus. The deadline for WAMPO members project submissions is Thursday, June 15th by the end of business.

Public comment is now open for a special amendment for the WAMPO Transportation Improvement Program (TIP). This special amendment will formally incorporate the approved Planning Walkable Places Program and budget into the TIP.

The funding for the Planning Walkable Places Program could represent up to \$2.6 million dollars for the coming grant years. The actual costs for the current call for projects may be be significantly lower depending on the demand for funding from WAMPO member jurisdictions.

Please submit your comments and/or questions to Jason O'Brien at <u>jaobrien@wichita.gov</u> or call 316-352-4861. For more information, please consider joining us at one of our upcoming regular public meetings:

- Transportation Advisory Committee: June 26, 2017 @ 10:00 AM
- Transportation Policy Body: July 11, 2017 @ 3:00 PM

Both meetings are open to the public at the WAMPO offices located at 271 W. 3rd street, Wichita, KS 67202 (second floor).

271 West Third, Suite 208 - Wichita, KS 67202-1212 - 316.268.4315 <u>wampo@wichita.gov</u> | <u>www.wampo.org</u>

WAMPO received in response two comments from members of the public, given here:

1. "I am a resident of Wichita and am responding to the request for public comments on these two programs. I have read the current plan and tried to understand the proposed amendments, but have had some difficulty following the details and technicalities.

However, as a general comment, I am strongly in favor of investing in transportation that improves choice of modes, encourages safe travel and improves the quality of life in the region. I believe that increased attention to and funding of transit, bicycle and pedestrian projects is essential to these goals. To the extent these programs and amendments advance these objectives, I support them. I also encourage WAMPO and the City of Wichita to continue to increase the focus on and funding of these objectives."

2. I am a senior citizen and a resident of west Wichita. As a member of the Sedgwick County Advisory Council on Aging, I often listen to commentary relating to senior mobility issues. However, the comments herein are strictly personal and don't represent any official communication from that body.

I first want to express appreciation to the City of Wichita as well as the Wichita Metropolitan Planning Organization for this PWP initiative! We all know the acute need for fixing streets and bridges, adding busses and routes, and rebuilding the north Junction. So to see a sizable amount of money made available for the express purpose of planning good PWP projects is great!

To me "walkability " means a radius of one mile. Given Wichita's existing street grids, it's a realistic planning radius. To illustrate: From my house to the corner of Central and Maize is exactly one mile. At that intersection there is an almost perfect "Node" where one can shop, bank, obtain many services (except for postal), and board a bus anywhere Wichita Transit goes. But...

Here's where PWP enters.

- Even that modest distance involves several stretches of dangerous "street walking" on residential streets where no sidewalk exists.
- The busses come and go rapidly and with VERY little time in which to catch one. Here's why:
- No "stopping recesses" in the curb-line exist, thus even a two minute dwell time, while crosswalk
 lights cycle, causes the bus to seriously block traffic. I have personally stood on the west side of
 Maize waiting on the light while an inbound bus zoomed south on Maize, thru the
 intersection, and made the left-turn green light onto Central --only to keep right on going up the
 hill and out of sight.
- No signage exists to tell WHEN and WHAT TIME the next bus is coming. Posted schedules would be a good start.
- Precise bus stop locations at this and many intersections are a mystery to virtually everybody I asked.
- No small sun/rain shelters exist.
- There is no satellite parking for bus to car transfer so I could drive to the node on a rainy day, then transfer to a bus for the rest of my journey.

 Several groceries have vacant spaces in their lots, but using private property that way really ought to be something that evolves from within a collaborative program(s) between, say Dillon's, Aldi and/or Wal-Mart and Wichita Transit.

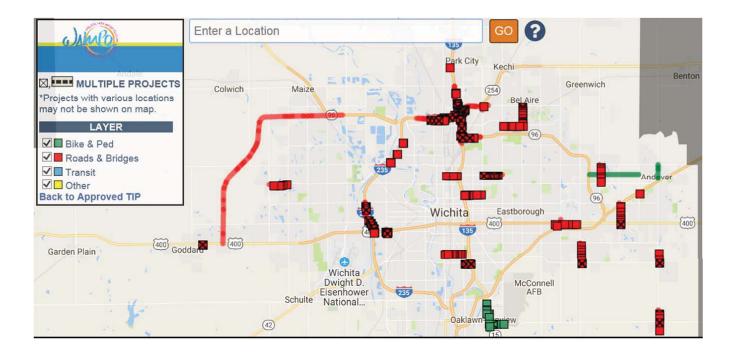
0

In summation, PWP nodes just like the one above exist all over Wichita's suburbs and out into the County. I hope you will identify them and then pick several for pilot projects. Once again, thanks for this opportunity.

FISCAL CONSTRAINT TABLE

PROGRAM	REV 2017	PROG 2017	BAL 2017	REV 2018	PROG 2018	BAL 2018	REV 2019	PROG 2019	BAL 2019
EARMARK	\$178,966	\$178,966	\$0	\$432,679	\$432,679	\$0	\$368,355	\$368,355	\$0
FTA 5307	\$5,350,000	\$5,350,000	\$0	\$5,147,239	\$5,147,239	\$0	\$0	\$0	\$0
FTA 5310	\$781,384	\$781,384	\$0	\$0	\$0	\$0	\$0	\$0	\$0
FTA 5339	\$475,042	\$475,042	\$0	\$1,009,021	\$1,009,021	\$0	\$0	\$0	
HSIP	\$2,650,000	\$2,650,000	\$0	\$1,500,000	\$1,500,000	\$0	\$1,500,000	\$1,500,000	\$0
KDOT-STP	\$8,258,685	\$8,258,685	\$0	\$38,000,000	\$38,000,000	\$0	\$26,875,976	\$26,875,976	\$0
MPO-CMAQ	\$2,522,512	\$2,271,492	\$251,020	\$2,252,122	\$2,271,502	(\$19,380)	\$1,981,732	\$1,441,112	\$540,620
MPO-STP	\$9,528,815	\$9,329,373	\$199,442	\$9,368,860	\$9,169,418	\$199,442	\$9,368,905	\$9,569,463	(\$200,558)
MPO-TA	\$703,901	\$381,564	\$322,337	\$1,048,561	\$726,224	\$322,337	\$1,048,564	\$726,227	\$322,337
NHPP	\$36,566,228	\$36,566,228	\$0	\$0	\$0	\$0	\$71,467,200	\$71,467,200	\$0
Fed SUBTOTAL	\$67,015,533	\$66,242,734	\$772,799	\$58,758,482	\$58,256,083	\$502,399	\$112,610,732	\$111,948,333	\$662,399
Local	\$83,086,663	\$83,086,663	\$0	\$10,771,210	\$10,771,210	\$0	\$12,904,102	\$12,904,102	\$0
State	\$85,617,189	\$85,617,189	\$0	\$1,400,000	\$1,400,000	\$0	\$7,940,800	\$7,940,800	\$0
TOTAL	\$235,719,385	\$234,946,586	\$772,799	\$70,929,692	\$70,427,293	\$502,399	\$133,455,634	\$132,793,235	\$662,399
PROGRAM	REV 2020	PROG 2020	BAL 2020	REV 2021	PROG 2021	BAL 2021	BAL TOTAL		
							(2017-2021)		
EARMARK	\$0	\$0	\$0	\$0	\$0	\$0	\$0		
FTA 5307	\$0	\$0	\$0	\$0	\$0	\$0	\$0		
FTA 5310	\$0	\$0	\$0	\$0	\$0	\$0	\$0		
FTA 5339	\$0	\$0	\$0	\$0	\$0	\$0	\$0		
HSIP	\$1,500,000	\$1,500,000	\$0	\$0	\$0	\$0	\$0		
KDOT-STP	\$0	\$0	\$0	\$0	\$0	\$0	\$0		
MPO-CMAQ	\$2,602,911	\$1,808,371	\$794,540	\$794,540	\$0	\$794,540	\$794,540		
MPO-STP	\$9,218,096	\$9,672,574	(\$454,478)	(\$454,478)	\$0	(\$454,478)	(\$454,478)		
MPO-TA	\$1,048,564	\$726,227	\$322,337	\$322,337	\$0	\$322,337	\$322,337		
NHPP	\$0	\$0	\$0	\$6,120,000	\$6,120,000	\$0	\$0		
Fed SUBTOTAL	\$14,369,571	\$13,707,172	\$662,399	\$6,782,399	\$6,120,000	\$662,399	\$662,399		
Local	\$2,089,372	\$2,089,372	\$0	\$0	\$0	\$0	\$0		
State	\$0	\$0	\$0	\$0	\$0	\$0	\$0		
TOTAL	\$16,458,943	\$15,796,544	\$662,399	\$6,782,399	\$6,120,000	\$662,399	\$662,399		

MAP OF APPROVED PROJECTS



Link to the interactive Project Tracker map (clickable when viewed online) with full project details:

https://projecttracker.wampo.org/map2/estormap_report_kml_V3.asp

Although the initial 2017 TIP adoption contains maps, we no longer maintain maps of TIP projects outside of Project Tracker. The PT interactive map is always available to the public and is updated with each amendment.

FULL PROJECT LISTING

Amendment 17-00 WAMPO

Transportation Improvement Program Fiscal Year 2017-2019

44 Projects Listed

R-17-01 (Ver 1) 17-00 FEDERAL

Contact(s): Darryl C. Lutz, P.E. 3163224101 dlutz@bucoks.com

Title: SW Butler Rd/SW 150th St Intersection (2018, 2019, 2020)

Lead Agency: Butler County

Scope: Reconstruct the SW Butler Rd/SW 150th St intersection and the SW Butler Rd approaches from its existing rural 2-lane roadway with a 2-way STOP controlled intersection to a 4-lane arterial standard with curb & gutter, raised median north and no median south and a signalized intersection with dedicated left turn lanes from SW 155th St. to SW 145th St. Project has a 10' wide multi-use path that will connect to an existing path at SW 120th St. and eventually connect to Rose

Hill.

Infaltion Assumptions: 2% per year increase.

Explain Funding Source: Local Matching funds from Butler County-Funding Source: Local Ad Valorem Property Taxes and Special City County Highway Funds. A copy of

the 2016 adopted budget and CIP is available on-line at http://www.bucoks.com/DocumentCenter/View/2848. The CIP begi

Primary Mode: Intersection Project Type: Phase of a Larger Project Bike/Ped: Y KDOT ID: (N/A)

County: Butler County Limits: SW Butler Rd beginning 0.5 miles south of SW 150th St., thence north 1 mile.

FED FY	Revenue Source	UT	PE	ROW	CON	CE	OP	TOTAL
2018	Local	\$300,000	\$500,000	\$250,000	\$0	\$0	\$0	\$1,050,000
2019	Local	\$0	\$0	\$0	\$1,960,508	\$217,834	\$0	\$2,178,342
2019	Local AC	\$0	\$0	\$0	\$3,439,492	\$382,166	\$0	\$3,821,658
2019	MPO-STP	\$0	\$0	\$0	\$900,000	\$100,000	\$0	\$1,000,000
2020	MPO-STP ACCP	\$0	\$0	\$0	\$3,439,492	\$382,166	\$0	\$3,821,658
	2017-2020 TOTAL	\$300,000	\$500,000	\$250,000	\$6,300,000	\$700,000	\$0	\$8,050,00
	2017-2020 + (Prior & Future Years) TOTAL	\$300,000	\$500,000	\$250,000	\$6,300,000	\$700,000	\$0	\$8,050,00

*ACCP is not part of Total

WAMPO Project Listing
Printed on Thursday, July 6, 2017

Page 1 of 28

le: KT	A Bridge -	159th St. East (2017, 2018, 2019, 2020))						
	-	of Andover	•	Contact(s): Leslie	F Mangus 316	7331303 Imangi	us @andoverks.c	om	
pe:		uct bridge and approaches to four-lane			•	•	-		
	Assumptions	0 11	Width With 10 bic	ycic/pedestriair p	attrio meet car	icht fahotional al	ia stractarar requ	irements.	
				U DE DAM			.0/ 11		
ain F	unding Soul	The project is included in the adopt						e to be funded b	by the
		existing 1% local retailers sales tax			ements. The pre				
ary I	Mode: Brido	ge - Other Road Project		a Larger Project		Bike/Ped:	<i>(</i>	KDOT ID:	(008 N0655-0
nty:	Butler Cou	nty Limits: 159th St. Eas	t approximately	1/2 mile south of	13th St. North				
	FED FY	Revenue Source	UT	PE	ROW	CON	CE	OP	TOTAL
	2017	EARMARK	\$0	\$178,966	\$0	\$0	\$0	\$0	\$178,966
	2017	Local	\$0	\$44,742	\$0	\$0	\$0	\$0	\$44,742
	2018	EARMARK	\$222,130	\$0	\$210,549	\$0	\$0	\$0	\$432,679
	2018	Local	\$55,532	\$0	\$52,637	\$0	\$0	\$0	\$108,169
	2019	EARMARK	\$0	\$0	\$0	\$368,355	\$0	\$0	\$368,355
	2019	Local	\$0	\$0	\$0	\$428,440	\$67,320	\$0	\$495,760
	2019	Local AC	\$0	\$0	\$0	\$624,923	\$125,077	\$0	\$750,000
	2019	MPO-STP	\$0	\$0	\$0	\$720,484	\$144,203	\$0	\$864,687
	2020	MPO-STP ACCP	\$0	\$0	\$0	\$624,923	\$125,077	\$0	\$750,000
		2017-2020 TOTAL	\$277,662	\$223,708	\$263,186	\$2,142,202	\$336,600	\$0	\$3,243,358
		2017-2020 + (Prior & Future Years) TOTAL	\$277,662	\$223,708	\$263,186	\$2,142,202	\$336,600	\$0	\$3,243,358

WAMPO Project Listing
Printed on Thursday, July 6, 2017

Page 2 of 28

44 Projects Listed

TA-17-01 (Ver 1) 17-00 FEDERAL

Title: Andover Rd. Bicycle Pedestrian Path 13th St. - 21st St. (2018, 2020)

Lead Agency: City of Andover Contact(s): Leslie E. Mangus City of Andover 3167331303 Imangus @andoverks.comLeslie E. Mangus

Scope: Remove existing 5' sidewalk and replace with 10' bicycle /pedestrian path to complete the North- South bike /ped connection between existing 10' bike/ped facilities at 21st St. and the Redbud Trail

Infaltion Assumptions: 4% annual

Explain Funding Source: The project is included in the adopted local CIP and the PE, R/W acquisition, utility relocation, and 20% local match are to be funded by the

existing 1% local retailers sales tax that is dedicated to street improvements.

Primary Mode: Ped/Bike Project Type: Stand Alone Bike/Ped: Y KDOT ID: (N/A)

County: Butler County Limits: Andover Rd. - From approximately 750' south of 21st St. to north end of KTA Bridge north of 13th St.

FED FY	Revenue Source	UT	PE	ROW	CON	CE	OP	TOTAL
2018	Local	\$0	\$69,120	\$144,000	\$0	\$0	\$0	\$213,120
2020	Local	\$0	\$0	\$0	\$138,240	\$41,472	\$0	\$179,712
2020	MPO-CMAQ	\$0	\$0	\$0	\$144,127	\$62,208	\$0	\$206,335
2020	MPO-TA	\$0	\$0	\$0	\$408,833	\$0	\$0	\$408,833
	2017-2020 TOTAL	\$0	\$69,120	\$144,000	\$691,200	\$103,680	\$0	\$1,008,00
	2017-2020 + (Prior & Future Years) TOTAL	\$0	\$69,120	\$144,000	\$691,200	\$103,680	\$0	\$1,008,00

WAMPO Project Listing
Printed on Thursday, July 6, 2017

Page 3 of 28

44 Projects Listed

(Ver 1) 17-00 **FEDERAL** Title: Andover Rd.: Four Mile Creek Bridge to SW 120th St. (2016, 2017) Lead Agency: City of Andover Contact(s): Leslie E. Mangus City of Andover 3167331303 Imangus @andoverks.comLeslie E. Mangus Improve to 4-lanes with curb and gutter, median, dedicated turn lanes, and 10 ft. bicycle/pedestrian sidewalk from the south end of the Butler County Four Mile Creek Bridge project through the SW 120th St. intersection. Infaltion Assumptions: 4% annual Explain Funding Source: The project is programmed for funding the the adopted City CIP. The CIP is funded by a local 1% retailer's sales tax dedicated to street improvements. KDOT ID: (087 N0635-01) Primary Mode: Road - Other Road Project Type: Stand Alone Bike/Ped: Y County: Butler County Limits: Andover Rd.: Four Mile Creek Bridge to SW 120th St. UT TOTAL FED FY Revenue Source ROW CON CE OP 2017 Local \$0 \$0 \$0 \$1,393,159 \$182,228 \$1,111,755 \$99,176 2017 MPO-STP \$0 \$4,843,724 \$0 \$0 \$4,447,018 \$396,706 \$0 <2017 Prior \$0 \$0 \$208.826 \$208,826 \$0 \$0 \$0 2017-2020 TOTAL \$0 \$182,228 \$5,558,773 \$495,882 \$0 \$6,236,883 \$0 2017-2020 + (Prior & Future Years) TOTAL \$6,445,709 \$0 \$208,826 \$182,228 \$5,558,773 \$495,882 \$0

K-17-UZ (VGI 1) 17-00	FEDERAL
Title: Woodlawn: 45th St to 37th St. N (201	9, 2020)
Lead Agency: City of Bel Aire	Contact(s): Anne Stephens, P.E. 3167442451 astephens@belaireks.gov
Scope: Reconstruct and pave Woodlawn	from the existing two lane section to a three-lane section with curb and gutter from 37th to 45th Streets. The project will include a
10' hike and bike path that connec	cts with the hike and bike path proposed for 37th Street from Oliver to Woodlawn that will be constructed in 2016. The intersection

of 45th and Woodlawn will also be reconstructed as a part of this project.

Infaltion Assumptions: KDOT's Inflation Rate Table was utilized to provide the estimate in YOE dollars.

Explain Funding Source: The City's portion of the project will be 100% debt financed.

Primary Mode: Road - Other Road Project Type: Stand Alone KDOT ID: (N/A) County: Sedgwick County Limits: Woodlawn, beginning at the north return of 37th Street and continuing through the intersection of 45th Street.

UT FED FY Revenue Source ROW CON CE TOTAL 2019 Local \$570,000 \$0 \$1,117,500 \$527,500 \$20,000 \$0 2020 Local \$0 \$0 \$1,846,180 \$0 \$0 \$1,054,980 \$791,200 \$4,219,920 2020 MPO-STP \$0 \$0 \$0 \$0 \$4,219,920 \$0 2017-2020 TOTAL \$7,183,600 \$570,000 \$527,500 \$20,000 \$5,274,900 \$791,200 \$0 2017-2020 + (Prior & Future Years) TOTAL \$7,183,600 \$570,000 \$527,500 \$5,274,900 \$20,000 \$791,200

WAMPO Project Listing

Page 4 of 28 Printed on Thursday, July 6, 2017

44 Projects Listed

INT-17-01 (Ver 1) 17-00 FEDERAL Title: Patriot Ave.: WB Right Turn Lane to K15 NB (2017, 2019, 2020) Lead Agency: City of Derby Contact(s): Dan Squires 3167886632 dansquires@derbyweb.com Scope: Design, land acquisition, utility relocation, signal modifications and construction of a right turn lane from westbound Patriot Ave. (63rd St. S.) to northbound K-15 Highway. Turn Lane will extend from K-15 to Commerce Drive and will be constructed to an urban standard including curb & gutter. Infaltion Assumptions: 4% inflation annually for 5 years Explain Funding Source: The City will incorporate the project into the 5 year CIP upon award of funding. It is anticipated that the City portion of the project costs will be paid through the issuance of general obligation bonds. Bike/Ped: N KDOT ID: (N/A) Primary Mode: Intersection Project Type: Stand Alone Limits: North side of Patriot Ave. (63rd St. S.) between Commerce Dr. and Highway K-15 County: Sedgwick County FED FY OP TOTAL Revenue Source ROW CON CE 2017 Local \$0 \$50,000 \$0 \$0 \$50,000 2019 \$0 \$100,000 Local \$50,000 \$0 \$50,000 \$0 \$0 2020 Local \$0 \$0 \$63,480 \$0 \$0 \$55,200 \$8,280 MPO-STP 2020 \$0 \$0 \$0 \$220,800 \$33,120 \$0 \$253,920 2017-2020 TOTAL \$467,400 \$0 \$50,000 \$50,000 \$50,000 \$276,000 \$41,400 2017-2020 + (Prior & Future Years) TOTAL \$276,000 \$0 \$467,400 \$50.000 \$50.000 \$50.000 \$41.400

3-17-02	(Ver 1) 17-00							FEDER/
ead Agency: (cope: Repla faltion Assump	ver Chisholm Creek on 61st Street North City of Park City ace a deficient bridge, construct a new 3 otions: 3yrs @ 1.5%/Yr.=4.5%	C			12026 cityclerk@ dge will have 10 t	,	n both sides of t	he bridge.
imary Mode:	. 3	oject Type: Stand Alor			Bike/Ped: Y	,	KDOT ID): (N/A)
FEDI	FY Revenue Source	UT	PE	ROW	CON	CE	OP	TOTAL
FED I 2017		UT \$0	PE \$150,000	ROW \$50,000	CON \$0	CE \$0	OP \$0	TOTAL \$200,000
	Local							
2017	Local Local	\$0	\$150,000	\$50,000	\$0	\$0	\$0	\$200,000
2017 2018	Local Local Local	\$0 \$50,000	\$150,000 \$0	\$50,000 \$0	\$0 \$0	\$0 \$0	\$0 \$0	\$200,000 \$50,000
2017 2018 2019	Local Local Local	\$0 \$50,000 \$0	\$150,000 \$0 \$0	\$50,000 \$0 \$0	\$0 \$0 \$1,000,000	\$0 \$0 \$150,000	\$0 \$0 \$0	\$200,000 \$50,000 \$1,150,000

WAMPO Project Listing

Page 5 of 28 Printed on Thursday, July 6, 2017

Amendment 17-01 WAMPO Transportation Improvement Program Fiscal Year 2017-2019

44 Projects Listed

	000	(Ver 2) 17-01							FEDERA
ie: 51	th St.: Bridg	ge over Floodway to Fiddler's Creek (201	17, 2018)						
ıd Aç	gency: City	of Valley Center	Co	ontact(s): Scott H	lildebrand City	of Valley Center	(316)755-7310 S	Hildebrand@va	alleycenterks
ope:	Improver	ments to the road base, repaving the roa	d, sidewalk, additi	on of turn lanes	at Seneca inter	section, and imp	rovements to sig	ht distance.	
ltion	Assumption	s: Inflation assumptions used are thos	se annlied to MOV	F 2040 for this n	roject in order t	n remain consist	ent		
		rce: Debt financing, general fund/CIP.	oc applica to MOV	L 2040 101 till3 p	roject in order t	to remain consist	ont.		
		U . U	Turner Ottom of Allow			Diller (De de		KDOTID	(007 NOCEO 04
mary	Mode: Koa	d - Other Road Project	Type: Stand Alor	ie		Bike/Ped:		KDOT ID	: (087 N0650-01
ounty	Sedgwick	County Limits: Wichita-Valle	y Center Floodwa	y Bridge to Fiddl	er's Creek on 5	th St. (85th St.).			
ounty	Sedgwick FED FY	County Limits: Wichita-Valle Revenue Source	y Center Floodwa	y Bridge to Fiddl	er's Creek on 5	th St. (85th St.).	CE	OP	TOTAL
ounty		- County	•	, ,		,	CE \$0	OP \$0	TOTAL \$200,000
ounty	FED FY	Revenue Source	UT	PE	ROW	CON			
ounty	FED FY 2017	Revenue Source Local	UT \$0	PE \$200,000	ROW \$0	CON \$0	\$0	\$0	\$200,000
ounty	FED FY 2017 2018	Revenue Source Local	UT \$0 \$0	PE \$200,000 \$0	ROW \$0 \$100,000	CON \$0 \$400,000	\$0 \$75,000	\$0 \$0	\$200,000 \$575,000

INT-14-001	(Ver 1) 17-00							FEDERAL
Title: 45th St. 8	& Hillside (2016, 2017)							
Lead Agency: (City of Wichita	С	ontact(s): Paul G	Sunzelman 3162	2684393 pgunze	elman@wichita.go	ov	
	ove the intersection to include left turn lan	•	zation. The proj	ect limits will ind	clude the railroa	d crossing on the	east and south	legs of the
inters	section. The west leg will include the 254	& Hillside off ramp.						
nfaltion Assump	otions: Recent cost estimate provided by	design consultant						
Explain Funding	Source: 50% federal funding, 50% City-is	sued General Obliga	ation bonds.					
Primary Mode:	ntersection Proje	ect Type: Stand Alor	ne		Bike/Ped:	N	KDOT ID	: (087 N0616-01)
County: Sedgw	vick County Limits: 45th & Hills	side - improvements	on the east and	south legs will	include the railro	oad crossings		
FED F	Y Revenue Source	UT	PE	ROW	CON	CE	OP	TOTAL
2017	HSIP	\$0	\$0	\$0	\$500,000	\$0	\$0	\$500,000
2017	Local	\$0	\$0	\$50,000	\$2,050,000	\$350,000	\$0	\$2,450,000
2017	MPO-CMAQ	\$0	\$0	\$0	\$1,218,353	\$0	\$0	\$1,218,353
2017	MPO-STP	\$0	\$0	\$0	\$881,647	\$0	\$0	\$881,647
<2017	7 Prior	\$0	\$300,000	\$0	\$0	\$0	\$0	\$300,000
	2017-2020 TOTAL	\$0	\$0	\$50,000	\$4,650,000	\$350,000	\$0	\$5,050,000
	2017-2020 + (Prior & Future Years) TOTA	- \$0	\$300,000	\$50,000	\$4,650,000	\$350,000	\$0	\$5,350,000

WAMPO Project ListingPrinted on Thursday, July 6, 2017 Page 6 of 28

Amendment 17-02 WAMPO Transportation Improvement Program Fiscal Year 2017-2019

44 Projects Listed

NT-15-001	(Ver 2) 17-02							FEDERA
tte: Intersectio	on: Douglas and Hydraulic							
ead Agency: Ci	ity of Wichita	c	ontact(s): Paul Gu	ınzelman City o	of Wichita (316)2	68-4393 pgunzel	man@wichita.g	gov
cope: Reduc signal.	e Hydraulic from 4 lanes to 3 la	anes, create a northbound and	d southbound left	turn lane, add	east and westbo	und left turn lane	es on Douglas. I	Replace traffic
faltion Assumpti	ions: 4%							
xplain Funding S	ource:							
rimary Mode: In	tersection	Project Type:			Bike/Ped:		KDOT ID	: (087 N0639-0
rimary Mode: In		Project Type: ntersection			Bike/Ped:		KDOT ID	: (087 N0639-0
	ck County Limits: II	* **	PE	ROW	Bike/Ped:	CE	KDOT ID	: (087 N0639-0 TOTAL
ounty: Sedgwid	ck County Limits: II	ntersection	PE \$0	ROW \$0		CE \$0		,
ounty: Sedgwid	ck County Limits: In Y Revenue Source	ntersection			CON		OP	TOTAL
FED FY 2017	ck County Limits: II Revenue Source HSIP	ntersection UT \$0	\$0	\$0	CON \$400,000	\$0	OP \$0	TOTAL \$400,000

ГА-14-016	(Ver 2) 17-02							FEDERA
itle: 17th and 1	8th St. Bikeway							
ead Agency: Cit	y of Wichita	Co	ntact(s): Paul Gu	unzelman City of	f Wichita (316)2	68-4393 pgunzel	man@wichita.g	ov
	uction of approximately 2.5 miles of bikew I connect to the porter Bike Route scheduons: 4%			ings of bike land	es nom the i-13	o Fatti to the Nos	alle bladley Fa	111 at 2 15t 5t.,
xplain Funding So	***							
pium i unumg o	741.001							
		Туре:			Bike/Ped: \	,	KDOT ID:	(087 TE0624-0
rimary Mode: Pe	d/Bike Project	•	st St. to I-135 P	ath	Bike/Ped: \	,	KDOT ID:	(087 TE0624-0
rimary Mode: Pe	d/Bike Project	•	st St. to I-135 P	ath	Bike/Ped: Y	CE	KDOT ID:	TOTAL
imary Mode: Pe	d/Bike Project k County Limits: from Rosalie	Bradley Path at 21						,
imary Mode: Pe	d/Bike Project k County Limits: from Rosalie Revenue Source	Bradley Path at 21	PE	ROW	CON	CE	OP	TOTAL
ounty: Sedgwid FED FY 2017	d/Bike Project k County Limits: from Rosalie Revenue Source Local	Bradley Path at 21	PE \$0	ROW \$0	CON \$23,400	CE \$0	OP \$0	TOTAL \$23,400

WAMPO Project ListingPrinted on Thursday, July 6, 2017

Page 7 of 28

44 Projects Listed

(Ver 1) 17-00 TA-17-02 **FEDERAL** Title: Redbud Path, K-96 to 159th (2017, 2019, 2020) Lead Agency: City of Wichita Contact(s): Paul Gunzelman 3162684393 pgunzelman@wichita.gov The project will construct a 10' path along the old railroad corridor. This project will connect the recently completed Redbud Path east of 159th that City of Andover constructed to the K-96 path. Infaltion Assumptions: Based on recent bids received on previous projects and 2% inflation per year Explain Funding Source: The project is funded with \$1,000,000 of local GO \$s from 2018-2020 in the 2015 - 2024 Capital Improvement Program. Primary Mode: Ped/Bike Project Type: Stand Alone Bike/Ped: Y KDOT ID: (N/A) Limits: Redbud Path, K-96 to 159th County: Sedgwick County FED FY UT OP TOTAL PΕ ROW CON CE 2017 Local \$0 \$0 \$50,000 \$50,000 \$0 \$0 \$0 2019 \$287,500 Local \$0 \$0 \$0 \$0 \$212,500 \$75.000 2019 Local AC \$0 \$0 \$317,394 \$0 \$0 \$305 417 \$11.977 мро-та 2019 \$0 \$0 \$0 \$332,083 \$13,023 \$0 \$345,106 2020 MPO-TA ACCP \$0 \$0 \$0 \$305,417 \$11,977 \$0 \$317,394 2017-2020 TOTAL \$1,000,000 \$0 \$50,000 \$0 \$850,000 \$100,000 \$0 2017-2020 + (Prior & Future Years) TOTAL \$1,000,000 \$0 \$50,000 \$0 \$850,000 \$100,000 \$0 *ACCP is not part of Total

R-11-015 (Ver 2) 17-02 FEDERAL

Title: Pawnee: Hydraulic to I-135 (2015, 2016, 2017)

Lead Agency: City of Wichita

Contact(s): Paul Gunzelman City of Wichita 3162684393 pgunzelman@wichita.gov

Scope: Reconstruct current 4-lane roadway to 5-lane roadway w/drainage improvements and sidewalk. Intersections of Pawnee & Hydraulic and Pawnee & K-15 will also be reconstructed w/upgraded signalization. Project includes bike path on the South side of Pawnee.

Infaltion Assumptions: Estimate is based on previous similar projects and a 2% inflation rate.

Explain Funding Source: This project is currently funded with federal funding distributed by WAMPO and city-issued general obligation bonds.

Primary Mode: Road - Other Road Project Type: Bike/Ped: Y KDOT ID: (087 N0597-01)

County: Sedgwick County Limits: On Pawnee, from Hydraulic to I-135

	2017-2020 + (Prior & Future Years) TOTAL	\$300,000	\$108,160	\$50,000	\$5,273,240	\$268,600	\$0	\$6,000,000
<2017	Prior	\$300,000	\$108,160	\$50,000	\$5,273,240	\$268,600	\$0	\$6,000,000
2017	MPO-STP ACCP	\$0	\$0	\$0	\$23,029	\$0	\$0	\$23,029
FED FY	Revenue Source	UT	PE	ROW	CON	CE	OP	TOTAL

*ACCP is not part of Total

WAMPO Project Listing
Printed on Thursday, July 6, 2017

Page 8 of 28

44 Projects Listed

R-13-001 (Ver 1) 17-00 FEDERAL

Title: 127th St. E.:13th St. N. to 21st St. N. (2016, 2017, 2018)

Lead Agency: City of Wichita

Contact(s): Paul Gunzelman City of Wichita 3162684393 pgunzelman@wichita.govPaul Gunzelman Ci

Scope: Construct a 3-lane facility including appropriate right turn decel lanes. Drainage improvements, including bridge extension at 127th & Edgewood to accommodate on-street bike lanes and sidewalk, will be included. 6' sidewalk will be constructed on each side of the road where space is available. Space is limited on the east side of 127th Street north of 13th Street.

Infaltion Assumptions: Recent cost estimate provided by design consultant

Explain Funding Source: 60% federal funding, 40% city-issued General Obligation bonds

Primary Mode: Road - Other Road Project Type: Stand Alone Bike/Ped: Y KDOT ID: (087 N0615-01)

County: Sedgwick County Limits: 127th St. E.: 13th St. N. to 21st St. N

FED FY	Revenue Source	UT	PE	ROW	CON	CE	OP	TOTAL
2017	Local	\$0	\$0	\$50,000	\$1,840,000	\$400,000	\$0	\$2,290,000
2017	Local AC	\$0	\$0	\$0	\$2,706,386	\$0	\$0	\$2,706,386
2017	MPO-CMAQ	\$0	\$0	\$0	\$482,003	\$0	\$0	\$482,003
2017	MPO-STP	\$0	\$0	\$0	\$171,611	\$100,000	\$0	\$271,611
2018	MPO-STP ACCP	\$0	\$0	\$0	\$2,706,386	\$0	\$0	\$2,706,386
<2017	Prior	\$0	\$260,000	\$0	\$0	\$0	\$0	\$260,000
	2017-2020 TOTAL	\$0	\$0	\$50,000	\$5,200,000	\$500,000	\$0	\$5,750,00
	2017-2020 + (Prior & Future Years) TOTAL	\$0	\$260,000	\$50,000	\$5,200,000	\$500,000	\$0	\$6,010,00

*ACCP is not part of Total

WAMPO Project Listing
Printed on Thursday, July 6, 2017

Page 9 of 28

Amendment 17-00 WAMPO Transportation Improvement Program Fiscal Year 2017-2019

44 Projects Listed

R-13-00)2	(Ver 1) 17-00							LOCAL
itle: 9th S	St.:I-135	to Hillside (2017, 2018)							
ead Agend	y: City	of Wichita		ontact(s): Paul G	unzelman City	of Wichita 31626	84393 pgunzelm	an@wichita.gov	Paul Gunzelma
s nfaltion As	signal/rousumptions	t a 2/3 lane roadway with draina undabout at 9th & Grove is also s: Estimate is based on previc rce: 100% City-issued General (peing evaluated. us similar projects and a			d/or on-street par	king is being con	sidered. Traffic	
		d - Other Road	Project Type: Stand Alo	ne		Bike/Ped: \	,	KDOT ID	: (N/A)
ounty: Se	edgwick	County Limits: 9th S	:: I-135 to Hillside						
	FED FY	Revenue Source	UT	PE	ROW	CON	CE	OP	TOTAL
	2017	Local	\$0	\$260,000	\$0	\$0	\$0	\$0	\$260,000
	2018	Local	\$0	\$0	\$104,000	\$3,528,000	\$208,000	\$0	\$3,840,000
		2017-2020 TOTAL	\$0	\$260,000	\$104,000	\$3,528,000	\$208,000	\$0	\$4,100,000
		2017-2020 + (Prior & Future Years)	TOTAL \$0	\$260,000	\$104,000	\$3,528,000	\$208,000	\$0	\$4,100,000

2-13-004 (Ver 2) 17	-02							FEDER/
le: 143rd St. E.: Kellogg	to Central (2016, 2017, 2018)							
ad Agency: City of Wichi	ta	Co	ntact(s): Paul Gu	unzelman City o	of Wichita 316268	84393 pgunzelm	an@wichita.go	V
Kellogg to the KT faltion Assumptions: Red	e facility including appropriate right. A bridge. The project will include the cost estimate provided by declarate funding 75% situations.	e improvements to esign consultant	the 143rd and I				•	ise path from
imary Mode: Road - Othe	6 federal funding, 75% city-issue Road Project		ion bonds		Bike/Ped: Y	,	KDOT ID	o: (087 N0614-0
. ,		31.						(
ounty: Sedgwick County	Limits: 143rd St. E.:	Kellogg to Central						
FED FY	Limits: 143rd St. E.: Revenue Source	Kellogg to Central	PE	ROW	CON	CE	OP	TOTAL
			PE \$0	ROW \$50,000	CON \$0	CE \$0	OP \$0	TOTAL \$50,000
FED FY	Revenue Source	UT						
FED FY 2017 Local	Revenue Source	UT \$0	\$0	\$50,000	\$0	\$0	\$0	\$50,000
FED FY 2017 Local 2017 Local 2017 MPO-	Revenue Source	UT \$0 \$0	\$0 \$0	\$50,000 \$0	\$0 \$763,029	\$0 \$0	\$0 \$0	\$50,000 \$763,029
FED FY 2017 Local 2017 Local 2017 MPO-	Revenue Source AC STP	UT \$0 \$0 \$0 \$0	\$0 \$0 \$0	\$50,000 \$0 \$0	\$0 \$763,029 \$2,573,133	\$0 \$0 \$263,838	\$0 \$0 \$0	\$50,000 \$763,029 \$2,836,971
FED FY 2017 Local 2017 Local 2017 MPO- 2018 MPO- <2017 Prior	Revenue Source AC STP	UT \$0 \$0 \$0 \$0 \$0 \$0	\$0 \$0 \$0 \$0	\$50,000 \$0 \$0 \$0	\$0 \$763,029 \$2,573,133 \$763,029	\$0 \$0 \$263,838 \$0	\$0 \$0 \$0 \$0	\$50,000 \$763,029 \$2,836,971 \$763,029

WAMPO Project Listing
Printed on Thursday, July 6, 2017 Page 10 of 28

Amendment 17-00 WAMPO Transportation Improvement Program Fiscal Year 2017-2019

44 Projects Listed

R-14-002	(Ver 1) 17-00							FEDERAL
tle: 37th St.: Oli	ver to Woodlawn (2015, 2016, 2017)							
ead Agency: City	of Wichita	C	ontact(s): Paul Gu	ınzelman 3162	2684393 pgunzel	lman@wichita.go	V	
cope: Reconst	truct 3-lane roadway. Including the Olive	r intersection, drai	nage, sidewalks.					
faltion Assumption	ns: Based on recent cost estimate prov	vided by design co	nsultant					
κplain Funding Soι	urce: This project is currently funded with	n federal funding d	istributed by WAI	MPO and city-is	ssued general ob	oligation bonds.		
dan ama Marda. Dan	ad - Other Road Project	Type: Stand Alor			Bike/Ped: \	,	KDOTID	: (087 N0613-01)
rimary Mode: Roa	au - Other Roau Project	Type. Stariu Alui	ie		bike/Ped:	ſ	KDO1 ID	: (007 100013-01)
ounty: Sedgwick					Bike/Ped: 1	1	KDOTID	: (UO7 NUO13-U1)
				ROW	CON	CE	OP	TOTAL
ounty: Sedgwick	County Limits: On 37th St N	I, from Oliver to Wo	oodlawn	ROW \$0				
ounty: Sedgwick	County Limits: On 37th St N Revenue Source	I, from Oliver to Wo	oodlawn		CON	CE	OP	TOTAL
FED FY 2017	County Limits: On 37th St N Revenue Source MPO-CMAQ ACCP	I, from Oliver to Wo	oodlawn PE \$0	\$0	CON \$571,136	CE \$0	OP \$0	TOTAL \$571,136

R-15-003	3 (/er 2) 17-01							FEDER/
tle: Green	wich, P	awnee to Harry (2017, 2018)							
ead Agency:	: City o	of Wichita	C	ontact(s): Paul G	unzelman Wich	ita Public Works	3162684393 pgi	ınzelman@wicl	nita.gov
cope: Re	econstru	ict current 2-lane roadway to a 3-lane ro	adwav w/drainad	e improvements	. sidewalk. and	multi-use path.	Riaht turn decel I	anes will be co	nstructed at
		e side streets. The intersection of Paw		•		•	•		
						uiii iailes ailu lia	anic signalization	•	
altion Assu				•	r year.				
plain Fundi	ling Sour	:e: 70% federal funding, 30% city-issue	d general obligati	ion bonds					
imary Mode	e: Road	- Other Road Project 1	Type: Stand Alor	ne		Bike/Ped: Y	,	KDOT ID	: (087 N0663-0
-				ne		Bike/Ped: Y	,	KDOT ID	: (087 N0663-0
ounty: Sed	dgwick (County Limits: Greenwich, P.	awnee to Harry						
ounty: Sed				ne PE	ROW	Bike/Ped: Y	CE	OP KDOT ID	TOTAL
ounty: Sed	dgwick (County Limits: Greenwich, P.	awnee to Harry		ROW \$0				
ounty: Sed	dgwick (ED FY	County Limits: Greenwich, P	awnee to Harry	PE		CON	CE	OP	TOTAL
FE 20	dgwick (ED FY 017	County Limits: Greenwich, P. Revenue Source Local	awnee to Harry UT \$0	PE \$150,000	\$0	CON \$0	CE \$0	OP \$0	TOTAL \$150,000
FE 20 20 20	dgwick (ED FY 017 018	County Limits: Greenwich, P. Revenue Source Local Local	awnee to Harry UT \$0 \$0	PE \$150,000 \$0	\$0 \$250,000	CON \$0 \$1,105,672	CE \$0 \$138,078	OP \$0 \$0	TOTAL \$150,000 \$1,493,750
FE 20 20 20	dgwick (ED FY 017 018	County Limits: Greenwich, P. Revenue Source Local Local MPO-CMAQ	UT \$0 \$0 \$0 \$0	PE \$150,000 \$0 \$0	\$0 \$250,000 \$0	CON \$0 \$1,105,672 \$125,505	CE \$0 \$138,078 \$143,622	OP \$0 \$0 \$0 \$0	TOTAL \$150,000 \$1,493,750 \$269,127

Page 11 of 28

2017-2020 + (Prior & Future Years) TOTAL

44 Projects Listed

\$4,800,000

\$0

(Ver 1) 17-00 **FEDERAL** Title: 17th Street, I-135 to Broadway (2018, 2019, 2020) Lead Agency: City of Wichita Contact(s): Paul Gunzelman City of Wichita 3162684393 pgunzelman@wichita.govPaul Gunzelman Ci Scope: The project will re-construct the existing 2-lane asphalt mat street to provide a 3-lane curb and gutter section to facilitate truck traffic. Drainage improvements will be made. In addition, bicycle improvements will be made to connect the Midtown Multi-use path (near 15th & Broadway) to the McAdams Multi-use path (at McAdams Park). Sidewalk improvements will also be made. Infaltion Assumptions: Based on recent bids received on previous projects and 2% inflation per year Explain Funding Source: The project is funded with \$4,800,000 of local GO \$s from 2019-2021 in the 2015 - 2024 Capital Improvement Program. KDOT ID: (N/A) Primary Mode: Road - Other Road Project Type: Stand Alone Bike/Ped: Y Limits: 17th Street, I-135 to Broadway County: Sedgwick County FED FY OP TOTAL Revenue Source PE ROW CON CE 2018 Local \$0 \$200,000 \$100,000 \$0 \$0 \$300,000 2019 \$0 \$0 \$1,125,000 Local \$0 \$0 \$1,025,000 \$100,000 2019 Local AC \$0 \$0 \$670,224 \$0 \$0 \$600,719 \$69,505 MPO-STP 2019 \$0 \$0 \$0 \$2,424,281 \$280,495 \$0 \$2,704,776 2020 MPO-CMAQ ACCP \$0 \$0 \$43,148 \$43,148 \$0 \$0 \$0 2020 MPO-STP ACCP \$0 \$0 \$0 \$600,719 \$26,357 \$0 \$627,076 2017-2020 TOTAL \$4,800,000 \$0 \$4,050,000 \$450,000 \$0 \$200,000 \$100,000

\$200,000

\$100,000

\$4,050,000

\$450,000

\$0

R-17-04	(Ver 1) 17-00							LOCAL
tle: 17th, Hillsid	e to Oliver (2015, 2019)							
ead Agency: City	of Wichita	С	ontact(s): Paul G	unzelman City	of Wichita 31626	84393 pgunzelm	an@wichita.gov	vPaul Gunzelman
ope: The pro	ject will consist of concrete repair, curb a	and gutter repair, a	nd re-striping of	17th Street fron	n a 4-lane facility	to a 3-lane facili	ty with on-stree	t bike lanes.
altion Assumptio	ns: Estimate is based on recent cost e	stimate			·		•	
	urce: \$1,500,000 of local GO \$s is progr		5-2024 CIP					
						_		
mary Mode: RO	au - Other Roau Project	t Type: Stand Alor	ne		Bike/Ped: Y	,	KDOT ID): (N/A)
ounty: Sedgwick			ne		Bike/Ped: Y	,	KDOT ID): (N/A)
			ne PE	ROW	Bike/Ped: Y	CE	OP KDOT ID	TOTAL
ounty: Sedgwick	County Limits: 17th Street,	Hillside to Oliver		ROW \$0				
punty: Sedgwick	County Limits: 17th Street, Revenue Source	Hillside to Oliver	PE	-	CON	CE	OP	TOTAL
punty: Sedgwick FED FY 2019	County Limits: 17th Street, Revenue Source Local	Hillside to Oliver UT \$0	PE \$0	\$0	CON \$1,250,000	CE \$100,000	OP \$0	TOTAL \$1,350,000

WAMPO Project Listing

Page 12 of 28 Printed on Thursday, July 6, 2017

44 Projects Listed

KDOT ID: (N/A)

(Ver 1) 17-00 **FEDERAL** Title: Mt. Vernon, Broadway to S.E. Blvd (2017, 2018, 2019, 2020) Lead Agency: City of Wichita Contact(s): Paul Gunzelman 3162684393 pgunzelman@wichita.gov Scope: The project will re-construct the existing street to provide a 3-lane roadway with on-street bike lanes. 6' sidewalks will be constructed on each side of Mt. Vernon. Traffic signal upgrades will be made at existing signalized intersections and crosswalks. Infaltion Assumptions: 2% inflation per year Explain Funding Source: The project is funded with \$4,300,000 of local GO \$s in 2019 and 2020 in the 2015 - 2024 Capital Improvement Program. Primary Mode: Road - Other Road Project Type: Stand Alone Bike/Ped: Y KDOT ID: (N/A) County: Sedgwick County Limits: Mt. Vernon, Broadway to S.E. Blvd FED FY UT OP TOTAL PΕ ROW CON CE 2017 Local \$0 \$0 \$187,000 \$187,000 \$0 \$0 \$0 2018 \$0 \$300,000 Local \$0 \$0 \$300,000 \$0 \$0 2019 \$0 \$0 \$1,000,000 Local \$0 \$0 \$900,000 \$100,000 2019 Local AC \$0 \$0 \$0 \$1,402,999 \$155,889 \$0 \$1,558,888 2019 MPO-CMAQ \$0 \$0 \$0 \$1,297,001 \$144,111 \$0 \$1,441,112 MPO-CMAQ ACCP 2020 \$0 \$0 \$1.558.888 \$0 \$0 \$1,402,999 \$155,889 \$4,487,000 \$0 \$187,000 \$300,000 \$3,600,000 \$400,000 \$0 2017-2020 + (Prior & Future Years) TOTAL \$4,487,000 \$0 \$300.000 \$3,600,000 \$400.000 \$0 \$187,000 *ACCP is not part of Total

LOCAL R-17-06

Title: 13th, 119th-135th (2019)

Lead Agency: City of Wichita

Contact(s): Paul Gunzelman City of Wichita 3162684393 pgunzelman@wichita.govPaul Gunzelman Ci

Bike/Ped: Y

Scope: Reconstruct the existing 2-lane asphalt mat street with a 3-lane curb and gutter section with drainage improvements. Right turn decel lanes will be constructed at appropriate intersecting streets. A 10' multiuse path will be constructed on the north side of 13th Street and a 6' sidewalk will be constructed on the south side of

Infaltion Assumptions: Estimate is based on recent bids received on similar projects and a 2% inflation rate per year.

Explain Funding Source: \$4,000,000 of local GO \$s is programmed in the 2015-2024 CIP in 2019.

Primary Mode: Road - Other Road Project Type: Stand Alone Limits: 13th Street, 119th St. W. to 135th St. W. County: Sedawick County

iity.	seugwick (Journey Limits. Tour Oucot,	1 10th Ot. W. to 1	ootii ot. vv.					
	FED FY	Revenue Source	UT	PE	ROW	CON	CE	OP	TOTAL
	2019	Local	\$0	\$0	\$0	\$3,600,000	\$400,000	\$0	\$4,000,000
		2017-2020 TOTAL	\$0	\$0	\$0	\$3,600,000	\$400,000	\$0	\$4,000,000
		2017-2020 + (Prior & Future Years) TOTAL	\$0	\$0	\$0	\$3,600,000	\$400,000	\$0	\$4,000,000

WAMPO Project Listing

Page 13 of 28 Printed on Thursday, July 6, 2017

44 Projects Listed

B-13-007 **FEDERAL** Title: Bridge Replacements on I-235 (KA-3109-01) (2013, 2015, 2016, 2017) Lead Agency: KDOT Contact(s): Rene Hart KDOT 785296-8593 reneh@ksdot.org Scope: Replace 5 bridges located on I-235, between Zoo Blvd and K-96. Bridges #096 & #097 (Arkansas River) located 1.09 & 1.08 miles northeast of Bickell St., #098 (25th St.) located at the junction of I-235/25th St. and Bridges #099 & #100 (Wichita Flood Control Canal) located 0.69 & 0.7 miles northeast of 25th St. Infaltion Assumptions: All KDOT estimates are based on a 4.5% inflation factor per year extended to the letting date of the project. Explain Funding Source: Project is funded with federal NHPP funding and State funding. Primary Mode: Bridge - Highway Project Type: Stand Alone Bike/Ped: N KDOT ID: (087 KA3109-01) Limits: I-235, between Zoo Blvd and K-96. County: Sedgwick County FED FY Revenue Source UT TOTAL ROW CON CE 2017 NHPP ACCP \$0 \$1,661,361 \$0 \$17,934,250 \$1,363,130 \$0 \$20,958,741 <2017 Prior \$360,000 \$2,000,000 \$21,775,236 \$1,633,142 \$0 \$25,768,378 \$0 2017-2020 + (Prior & Future Years) TOTAL \$25,768,378 \$360,000 \$2,000,000 \$1,633,142 \$0 \$0 \$21,775,236 *ACCP is not part of Total

ICH-12-008 (Ver 3) 17-02 **FEDERAL**

Title: I-235/US-54 & I-235/Central - Phase I (KA-0161-04) (2011, 2013, 2014, 2015, 2016, 2017, 2018, 2019)

Contact(s): Rene Hart KDOT (785)296-8593 reneh@ksdot.org Lead Agency: KDOT

Scope: Phase 1 reconstruction of the I-235/US-54 interchange includes construction of flyover ramps to replace the existing loop ramps for the NB I-235 to WB US-54 and SB I-235 to EB US-54 movements, construction of auxiliary lanes on I-235 from US-54 to the Central interchange, and reconstruction of the West Street

Infaltion Assumptions: All KDOT estimates are based on a 4.5% inflation factor per year extended to the letting date of the project.

Explain Funding Source: Federal funds used by KDOT, state KDOT funds, and Sedgwick County

Primary Mode: Interchange Project Type: Bike/Ped: KDOT ID: (087 KA0161-04)

Limits: I-235 and the interchanges at I-235/US-54 (Kellogg) County: Sedgwick County

FED F	FY Revenue Source	UT	PE	ROW	CON	CE	OP	TOTAL
2017	KDOT-STP ACCP	\$0	\$0	\$0	\$8,258,685	\$0	\$0	\$8,258,685
2018	KDOT-STP ACCP	\$0	\$0	\$0	\$35,000,000	\$3,000,000	\$0	\$38,000,000
2019	KDOT-STP ACCP	\$0	\$0	\$0	\$24,589,462	\$2,286,514	\$0	\$26,875,976
<2017	7 Prior	\$5,481,442	\$8,850,795	\$15,800,991	\$104,448,147	\$8,715,682	\$0	\$143,297,057
	2017-2020 + (Prior & Future Years) TOTAL	\$5,481,442	\$8,850,795	\$15,800,991	\$104,448,147	\$8,715,682	\$0	\$143,297,057

*ACCP is not part of Total

WAMPO Project Listing

Page 14 of 28 Printed on Thursday, July 6, 2017

Amendment 17-02 WAMPO Transportation Improvement Program Fiscal Year 2017-2019

44 Projects Listed

ICH-1	7-01	(Ver 2) 17-02							STATE
itle: No	orth Junctic	on Project (I-135, I-235, K-25	4, K-96) (KA-3232-01) (201	6)					
ead Age	ency: KDO	т		Contact(s): Rene H	art KDOT 7852	968593 reneh@	ksdot.org		
cope:	construct	old, Orange and Purple Phas ible segments for the ultimate			•	•		•	•
	study for Assumptions unding Sour	' '	based on a 4.5% inflation fa	ctor per year exte	nded to the letti	ng date of the p	roject		
xplain F	Assumptions	All KDOT estimates are STP, NHPP, & State	based on a 4.5% inflation fa	actor per year exte	nded to the letti	ng date of the p	<u>, </u>	KDOT IE): (087 KA3232-
xplain F	Assumptions unding Sour	s: All KDOT estimates are ce: STP, NHPP, & State change					<u>, </u>	KDOT IE): (087 KA3232-
xplain F rimary N	Assumptions Funding Sour Mode: Inter	s: All KDOT estimates are ce: STP, NHPP, & State change	Project Type:				<u>, </u>	KDOT IE	0: (087 KA3232-0 TOTAL
xplain F	Assumptions funding Sour Mode: Inter Sedgwick	s: All KDOT estimates are rec: STP, NHPP, & State change County Limits: I-2	Project Type: 235/I-135/K-254/K-96 interch	nange in North Wid	chita	Bike/Ped: N	ı		(

INT-17-002 (Ver	r 2) 17-02							STATE
ritle: Intersection Imp	provements at US-54 and Barber Dr. (2018)						
ead Agency: KDOT		Co	ontact(s): Nelda E	Buckley KDOT	(785) 368-7099 1	nelda.buckley@k	s.gov	
Scope: Intersection	Improvements in Goddard			•	` '		· ·	
nfaltion Assumptions:	4%							
	State Corridor Management Funds							
Primary Mode: Intersec	ction Project 1	Гуре:			Bike/Ped:	٧	KDOT ID	: (087 KA4362-01
Primary Mode: Intersection County: Sedgwick County:			ırd		Bike/Ped:	N	KDOT ID	o: (087 KA4362-01
-			ard PE	ROW	Bike/Ped: 1	CE	OP KDOT ID	D: (087 KA4362-01
County: Sedgwick Cou	unty Limits: US-54 and Ba	rber Dr. in Godda		ROW \$0				
FED FY 2018	unty Limits: US-54 and Ba	urber Dr. in Godda	PE		CON	CE	OP	TOTAL

WAMPO Project Listing
Printed on Thursday, July 6, 2017

Page 15 of 28

44 Projects Listed

\$93,808,000

\$0

FEDERAL Title: I-235/I-135/K-254 Interchange (North Junction) Green Phase (KA-3110-01) Lead A(2043, 2006, T2017, 2019, 2021) Contact(s): Rene Hart KDOT (785)296-8593 reneh@ksdot.org Green Phase of North Junction Project. Reconstruct I-235 from east of Meridian Avenue to west of I-135, replace bridges, add continuous auxiliary lanes, improve the interchange at Broadway Avenue, and construct a connector road from Seneca Street to Meridian Avenue north of I-235. Infaltion Assumptions: All KDOT estimates are based on a 4.5% inflation factor per year extended to the letting date of the project. **Explain Funding Source:** Primary Mode: Road - Highway Project Type: Bike/Ped: N KDOT ID: (087 KA3110-01) Limits: I-235, from east of Meridian Avenue to west of I-135 County: Sedgwick County FED FY Revenue Source UT TOTAL ROW CON CE 2017 State \$400,000 \$0 \$400,000 \$0 \$0 \$0 \$0 2017 \$3,600,000 \$0 \$3,600,000 State AC \$0 \$0 \$0 \$0 2019 NHPP \$0 \$71,467,200 \$0 \$0 \$0 \$66.681.450 \$4,785,750 2019 State \$0 \$0 \$0 \$7,409,050 \$531,750 \$0 \$7,940,800 <2017 Prior \$0 \$2,800,000 \$7,600,000 \$0 \$0 \$0 \$10,400,000 >2020 \$0 \$6,120,000 Future \$3,600,000 \$2.520,000 \$0 \$0 \$0 2017-2020 TOTAL \$83,408,000 \$4,000,000 \$0 \$0 \$74,090,500 \$5,317,500 \$0

R-11-005 (Ver 2) 17-02 **FEDERAL**

Title: US-54: Cypress to Wiedemann 6-Lane Reconstruction (KA-2382-01)

2017-2020 + (Prior & Future Years) TOTAL

Lead A(220) \$1:, 260 6, T2016, 2017)

Contact(s): Rene Hart KDOT 7852968593 reneh@ksdot.org

\$7,600,000

\$74.090.500

\$5.317.500

Reconstruct US-54/Kellogg Ave. to a 6-Lane Freeway section with frontage roads from Cypress East to Wiedemann with interchange(s) at Webb Road and the Kansas Turnpike Authority (KTA).

\$2.800.000

Infaltion Assumptions: All KDOT estimates are based on a 4.5% inflation factor per year extended to the letting date of the project.

\$4.000.000

Explain Funding Source: Project funded with federal funds awarded by KDOT, State KDOT funding, and City of Wichita funidng.

Primary Mode: Road - Highway Project Type: KDOT ID: (087 KA2382-01)

Limits: Cypress East to Wiedemann County: Sedgwick County

with interchange(s) at Webb Road and the Kansas Turnpike Authority (KTA).

	***************************************	.90(0) at 11000 .	1000 0110 110	anoue rumpine r				
FED FY	Revenue Source	UT	PE	ROW	CON	CE	OP	TOTAL
2017	NHPP ACCP	\$0	\$0	\$0	\$15,366,804	\$240,683	\$0	\$15,607,487
<2017	Prior	\$6,515,000	\$6,000,000	\$21,000,000	\$97,874,000	\$8,500,000	\$0	\$139,889,000
	2017-2020 + (Prior & Future Years) TOTAL	\$6,515,000	\$6,000,000	\$21,000,000	\$97,874,000	\$8,500,000	\$0	\$139,889,000

*ACCP is not part of Total

WAMPO Project Listing

Page 16 of 28 Printed on Thursday, July 6, 2017

Amendment 17-02 WAMPO Transportation Improvement Program Fiscal Year 2017-2019

44 Projects Listed

R-15-	005 ((Ver 2) 17-02								STATE
itle: Ri	ght of Way	Acquisition 1	for Northwest Wichita Bypa	ss - (K-8235-02, K	-8234-03, K-82	234-04)				
ead Ag	046) KDO	T .		Co	ontact(s): Rene	Hart KDOT 7852	968593 reneh@	ksdot.org		
cope:	Right of V	Vay Acquisiti	on for a 4-Lane Freeway S	ection						
faltion	- Assumptions	: All KDO	T estimates are based on a	a 4.5% inflation fac	tor per vear ext	tended to the letti	ng date of the p	roiect		
kplain I	unding Sour		te of Kansas agrees to prov					•	City of Godda	ard and City of
				. ,		. ,		oougwion ooung	,, 0.1, 0. 00000	ara arra ony or
			out not to exceed the amou	nt specified in the o		. ,	Bike/Ped:			: (N/A)
rimary		Maize, b d - Highway	out not to exceed the amou	nt specified in the o	city state agree	ment	Bike/Ped:	N	KDOT ID	
rimary	Mode: Road	Maize, b d - Highway County	out not to exceed the amou	nt specified in the o	city state agree	ment	Bike/Ped:	N	KDOT ID	
rimary	Mode: Road Sedgwick (Maize, b d - Highway County	out not to exceed the amout Project Limits: Northwest W	nt specified in the o Type: ichita Bypass: Fror	n approx. 3.5 n	ment miles north of US-	Bike/Ped: 154 northeast to	N K-96 near 45th S	KDOT ID	: (N/A)

R-17-07	7 (\	Ver 2) 17-02							STATE
itle: US-5	54: Kellog	g Ave. from 0.25 miles west of Greenwi	ich Rd., east to 0	.1 miles east of	127th St. (2017)			
ead Agend	cy: KDO	Γ		Contact(s): Rene	Hart KDOT (785	5)296-8593 rene.	hart@ks.gov		
cope: F	Reconstru	ict US-54/Kellogg Ave. to a 6-Lane Free	way section with	frontage roads	from Wiedemar	in to 127th St.			
faltion As	sumptions	: 4%	•	J					
		ce: ¡State, Local, KTA							
			Гуре:			Bike/Ped:	V	KDOT II	: (087 KA2389-0
rimary Mo		- Highway Project		Rd, east to 127	7th St.	Bike/Ped:	N	KDOT II	o: (087 KA2389-0
ounty: Se	ode: Road	- Highway Project		Rd, east to 127	7th St.	Bike/Ped: CON	N CE	OP KDOT II	D: (087 KA2389-0
rimary Mo county: Se	ode: Road edgwick C	- Highway Project County Limits: US-54: just we	est of Greenwich	· ·			•		,
rimary Mo	ode: Road edgwick C FED FY	- Highway Project County Limits: US-54: just we Revenue Source	est of Greenwich	PE	ROW	CON	CE	OP	TOTAL
rimary Mo County: Se	ode: Road edgwick C FED FY 2017	- Highway Project 1 County Limits: US-54: just we Revenue Source Local	est of Greenwich UT \$1,500,000	PE \$6,380,500	ROW \$6,000,000	CON \$54,997,465	CE \$2,032,811	OP \$0	TOTAL \$70,910,776

WAMPO Project ListingPrinted on Thursday, July 6, 2017

Page 17 of 28

Amendment 17-00 WAMPO Transportation Improvement Program Fiscal Year 2017-2019

44 Projects Listed

3-17-	01	(Ver 1) 17-00							FEDER/
itle: R	ailroad Safe	ety Crossing Improvements (2016, 2017	, 2018, 2019, 2020	0)					
ead Ag	ency: KDO	T	Co	ontact(s): Rene H	art KDOT 7852	2968593 reneh@	ksdot.org		
cope:	Provide 3	3 railroad safety improvements in the WA	AMPO region per y	ear.					
faltion	Assumptions	s: All KDOT estimates are based on a	4.5% inflation fac	tor per year exte	nded to the let	ting date of the p	roject		
xplain	Funding Soul	rce: State Funds (AC-HSIP)							
rimary	Mode: Safe	ty Project	Type: Stand Alon	е		Bike/Ped:		KDOT ID	: (N/A)
county:	Sedgwick	County Limits: Various locat	ions to be determi	ned					
	FED FY	Revenue Source	UT	PE	ROW	CON	CE	OP	TOTAL
	2017	HSIP ACCP	\$0	\$0	\$0	\$1,750,000	\$0	\$0	\$1,750,000
	2017	State AC	\$0	\$0	\$0	\$1,500,000	\$0	\$0	\$1,500,000
	2018	HSIP ACCP	\$0	\$0	\$0	\$1,500,000	\$0	\$0	\$1,500,000
	2018	State AC	\$0	\$0	\$0	\$1,500,000	\$0	\$0	\$1,500,000
	2019	HSIP ACCP	\$0	\$0	\$0	\$1,500,000	\$0	\$0	\$1,500,000
	2019	State AC	\$0	\$0	\$0	\$1,500,000	\$0	\$0	\$1,500,000
	2020	HSIP ACCP	\$0	\$0	\$0	\$1,500,000	\$0	\$0	\$1,500,000
	2020	State AC	\$0	\$0	\$0	\$1,500,000	\$0	\$0	\$1,500,000
	<2017	Prior	\$0	\$0	\$0	\$1,750,000	\$0	\$0	\$1,750,000
		2017-2020 TOTAL	\$0	\$0	\$0	\$6,000,000	\$0	\$0	\$6,000,000
		2017-2020 + (Prior & Future Years) TOTAL	\$0	\$0	\$0	\$7,750,000	\$0	\$0	\$7,750,000

ITS-15-003 (Ver 1) 17-00						FEDER/
Title: Wichita TMC Phase 4 (KA-3602-01) (2016, 2018)						
ead Agency: KDOT	Contact(s): Rene	Hart KDOT 7852968	593 reneh@l	sdot.org		
cope: Installation of up to 7 cameras and sensors along	g K-96 and soutwest corner of I-2	35. Communication	upgrades from	n radio to fiber v	ill also be mad	e.
faltion Assumptions: All KDOT estimates are based on	a 4.5% inflation factor per vear ex	tended to the letting (date of the or	oiect		
	' '	J	date of the pi	ojoot.		
volain Funding Source: This project is funded by State fund	ds (KDOT) and federal funds awa	rded by WAMPO				
	_ ' /	rded by WAMPO.	Bike/Ped: N		KDOT ID	: (087 KA3602-
xplain Funding Source: This project is funded by State fundrimary Mode: Technology Project County: Sedgwick County Limits: K-96 and so		rded by WAMPO.	Bike/Ped: N		KDOT ID	: (087 KA3602-
rimary Mode: Technology Project	Type: Stand Alone	rded by WAMPO.	Bike/Ped: N	CE	KDOT ID	: (087 KA3602-
rimary Mode: Technology Project county: Sedgwick County Limits: K-96 and so	Type: Stand Alone uthwest corner of I-235	,				(11111111111111111111111111111111111111
rimary Mode: Technology Project County: Sedgwick County Limits: K-96 and sor FED FY Revenue Source	t Type: Stand Alone uthwest corner of I-235 UT PE	ROW	CON	CE	OP	TOTAL

WAMPO Project ListingPrinted on Thursday, July 6, 2017 Page 18 of 28 TA-14-017 (Ver 1) 17-00 FEDERAL

Title: Aviation Pathway Phase 2 (2016, 2017, 2018, 2019)

Lead Agency: Sedgwick County - Public Works

Contact(s): James Weber Sedgwick County Public Works (316)660-1773 jim.weber@sedgwick.govJan

Scope: Construction of a 10 foot wide multi-use pathway, street crossings, railroad crossings, drainage structures and amenities. Begins on the southwest corner of 47th St. South and Oliver (terminus of phase 1) and extends west along 47th, north along Clifton and Englewood to MacArthur (existing Wichita pathway) and includes an extension south along Clifton from 47th St. South to serve the Oaklawn School.

Infaltion Assumptions: Estimate based on 2016 dollars. Inflation factor of 3% for each succeeding year.

Explain Funding Source: The local share of the project cost will be split by Sedgwick County and Derby. The local funds will come from local sales tax or general funds of each community.

Primary Mode: Ped/Bike

Project Type: Phase of a Larger Project

Bike/Ped: Y

KDOT ID: (087 TE0433-01)

County: Sedgwick County

Limits: Begins on the southwest corner of 47th St. South and Oliver (terminus of phase 1) and extends west along 47th, north along Clifton and Englewood to MacArthur (existing Wichita pathway) and includes an extension south along Clifton from 47th St. South to s

FED FY	Revenue Source	UT	PE	ROW	CON	CE	OP	TOTAL
2017	Local	\$0	\$0	\$40,000	\$284,500	\$88,400	\$0	\$412,900
2017	Local AC	\$0	\$0	\$0	\$788,636	\$0	\$0	\$788,636
2017	MPO-TA	\$0	\$0	\$0	\$265,864	\$45,500	\$0	\$311,364
2018	MPO-TA ACCP	\$0	\$0	\$0	\$626,224	\$0	\$0	\$626,224
2019	MPO-TA ACCP	\$0	\$0	\$0	\$162,412	\$0	\$0	\$162,412
<2017	Prior	\$0	\$40,000	\$0	\$0	\$0	\$0	\$40,000
	2017-2020 TOTAL	\$0	\$0	\$40,000	\$1,339,000	\$133,900	\$0	\$1,512,900
	2017-2020 + (Prior & Future Years) TOTAL	\$0	\$40,000	\$40,000	\$1,339,000	\$133,900	\$0	\$1,552,900

*ACCP is not part of Total

WAMPO Project Listing
Printed on Thursday, July 6, 2017

44 Projects Listed

TA-15-002 (Ver 1) 17-00 FEDERAL

Title: Derby to Mulvane Pathway (2017, 2018, 2019)

Lead Agency: Sedgwick County - Public Works

Contact(s): James Weber Sedgwick County Public Works (316)660-1773 jim.weber@sedgwick.govJan

Scope: Construction of a 10 foot wide multi-use pathway and amenities along the west side of Rock Road from the existing pathway at Woodbrook and Rock in Derby to the existing pathways at 103rd St. S. and Rock Road in Mulvane.

Infaltion Assumptions: Estimate based on 2016 dollars. Inflation factor of 3% for each succeeding year.

Explain Funding Source: The local share will be split by Derby, Mulvane and Sedgwick County. The local funds will come from local sales tax or general funds of each community.

Primary Mode: Ped/Bike Project Type: Stand Alone Bike/Ped: Y KDOT ID: (087 TE0434-01)

County: Sedgwick County

Limits: Running south along Rock Road from the intersection of Rock Road and Woodbrook in Derby to the intersection of Rock Road and 103rd St. S. in Mulvane.

FED FY	Revenue Source	UT	PE	ROW	CON	CE	OP	TOTAL
2017	Local	\$60,000	\$40,000	\$0	\$0	\$0	\$0	\$100,000
2018	MPO-CMAQ	\$0	\$0	\$0	\$172,086	\$0	\$0	\$172,086
2018	MPO-STP	\$0	\$0	\$0	\$349,438	\$0	\$0	\$349,438
2018	MPO-TA	\$0	\$0	\$0	\$23,615	\$76,385	\$0	\$100,000
2019	MPO-TA ACCP	\$0	\$0	\$0	\$218,709	\$0	\$0	\$218,709
	2017-2020 TOTAL	\$60,000	\$40,000	\$0	\$545,139	\$76,385	\$0	\$721,524
	2017-2020 + (Prior & Future Years) TOTAL	\$60,000	\$40,000	\$0	\$545,139	\$76,385	\$0	\$721,524

*ACCP is not part of Total

WAMPO Project Listing
Printed on Thursday, July 6, 2017

44 Projects Listed

TA-15-007 (Ver 1) 17-03 FEDERAL Title: Meridian Pedestrian Bridge (2015, 2016, 2017)

Lead Agency: Sedgwick County - Public Works Contact(s): James Weber Sedgwick County Public Works 3166601773 jim.weber@sedgwick.govJames

Scope: Construction of a 14 foot wide pedestrian bridge, 10 foot wide connecting pathways, lighting and associated amenities to cross the Wichita-Valley Center Flood Control Project (63rd St. South at Meridian). The connecting pathway begins at the the north terminus of the existing pathway at the north city limits of Haysville and ends at the south terminus of the existing Sedgwick County pathway on the north side of 63rd St. South.

Infaltion Assumptions: No adjustments required, letting is expected within the calendar year.

Explain Funding Source: The local funds will come from local sales tax or general funds.

KDOT ID: (087 TE0432-01) Primary Mode: Ped/Bike Project Type: Stand Alone Bike/Ped: Y County: Sedgwick County

Limits: The bridge is located on the east side of Meridian over the Wichita-Valley Center Flood Control Project (63rd St. South at Meridian). The connecting pathway begins at the the north terminus of the existing pathway at the north city limits of

Haysville an

FED FY	Revenue Source	UT	PE	ROW	CON	CE	OP	TOTAL
2017	MPO-TA ACCP	\$0	\$0	\$0	\$400,160	\$0	\$0	\$400,160
<2017	Prior	\$0	\$100,000	\$0	\$2,683,626	\$210,000	\$0	\$2,993,626
	2017-2020 + (Prior & Future Years) TOTAL	\$0	\$100,000	\$0	\$2,683,626	\$210,000	\$0	\$2,993,626

*ACCP is not part of Total

WAMPO Project Listing Printed on Thursday, July 6, 2017

Page 21 of 28

44 Projects Listed

(Ver 1) 17-00 **FEDERAL**

Title: WAMPO Air Quality Conformity (2017)

Lead Agency: WAMPO

Contact(s): Chris Upchurch 3162684457 cupchurch@wichita.gov

Scope: In the event that the Wichita area is designated as a non-attainment area for ozone, WAMPO will be required under federal law to carry out the air quality conformity process. This requires modeling the on-road mobile emissions for the WAMPO region and preparing a conformity determination report. This project will provide funds to hire a consultant to do the emissions modeling work and assist WAMPO in preparing the conformity determination document. This project will only proceed if the WAMPO region is designated as a non-attainment area. If we are not designated, WAMPO will terminate this project before any funds are spent, freeing up that funding for other projects in the TIP.

Infaltion Assumptions: The cost estimate incorporates a 2-4% annual increase in the cost of labor.

Explain Funding Source: The local match will be funded out of some combination of WAMPO's existing local funds, a special dues assessment, and KDOT state funding (to be negotiated).

Primary Mode: Planning & Outreach KDOT ID: (N/A) Project Type:

County:	Sedgwick	County Limits: n/a							
	FED FY	Revenue Source	IMP	PE	ROW	CON	CE	OP	TOTAL
	2017	Local	\$40,000	\$0	\$0	\$0	\$0	\$0	\$40,000
	2017	MPO-STP	\$160,000	\$0	\$0	\$0	\$0	\$0	\$160,000
		2017-2020 TOTAL	\$200,000	\$0	\$0	\$0	\$0	\$0	\$200,000
		2017-2020 + (Prior & Future Years) TOTAL	\$200,000	\$0	\$0	\$0	\$0	\$0	\$200,000

WAMPO Project Listing Printed on Thursday, July 6, 2017

44 Projects Listed

P-17-02 (Ver 1) 17-00 FEDERAL

Title: Asset Management (2019)

Lead Agency: WAMPO

Contact(s): Gloria J Jeff 3153524854 gjeff@wichita.gov

This project will address the MOVE 2040 implementation recommendation. It will continue the activities undertaken in the 2016 Unified Planning Work Program. This will include: Initiation of the recommended regional asset management initiative, acquisition of data, purchase of associated tools, training for transportation owners and jurisdictions on asset management related initiatives, and if determined processing and analysis software. The effort will also include an outreach effort to the member jurisdictions' public works organizations. The transit element will be implemented consistent with the regional approach and the federal requirements for "State of Good Repair" with the City of Wichita Transit Department and the paratransit operators in the region. An effort will be made to include the transportation networks operators and owners to integrate the public and private components. This will be the second of a multiple step approach to establish an on-going regional asset management process.

Infaltion Assumptions: 4% per year. It is anticipated that the work will be done under a single contract and be a fixed cost contract.

Explain Funding Source: The WAMPO cash account includes the annual dues collected from the member jurisdictions

Primary Mode: Planning & Outreach Project Type: Stand Alone Bike/Ped: Y KDOT ID: (N/A)

County: Sedgwick County Limits: Region wide

у.	seugwick c	Journey Limits: Region wide							
	FED FY	Revenue Source	IMP	PE	ROW	CON	CE	OP	TOTAL
	2019	Local	\$100,000	\$0	\$0	\$0	\$0	\$0	\$100,000
Ī	2019	MPO-STP	\$400,000	\$0	\$0	\$0	\$0	\$0	\$400,000
		2017-2020 TOTAL	\$500,000	\$0	\$0	\$0	\$0	\$0	\$500,000
		2017-2020 + (Prior & Future Years) TOTAL	\$500,000	\$0	\$0	\$0	\$0	\$0	\$500,000

Amendment 17-02.1 WAMPO
Transportation Improvement Program Fiscal Year 2017-2019

44 Projects Listed

P-17-0)3	(Ver 1) 17-02.1							FEDER/
itle: Pla	anning Wa	Ikable Places Program							
ead Age	ency: WAN	MPO	C	ontact(s): Jason (Brien WAMPO	(316)352-4861	jaobrien@wichita	a.gov	
_	-	oversees small walkability-focused plann				(0.0)00=	,	9	
-		•	iiig projecto iii tii	o region					
faltion A	Assumption	s: 4%							
kplain F	unding Sou	ce: Year-end balance funds							
rimary N	Mode: Plan	ning & Outreach Project T	ype:			Bike/Ped: Y	/	KDOT ID): (N-067-17)
-			ype:			Bike/Ped: Y	′	KDOT ID): (N-067-17)
-	Butler Cou	nty, Sedgwic Limits: MPO Area							,
-			ype:	PE	ROW	Bike/Ped: Y	CE	OP KDOT ID	70TAL
-	Butler Cou	nty, Sedgwic Limits: MPO Area		PE \$0	ROW \$0				,
-	Butler Cou	nty, Sedgwic Limits: MPO Area Revenue Source	IMP	\$0	\$0	CON \$0	CE \$0	OP	TOTAL
-	Butler Cou FED FY 2017 2017	Revenue Source Local MPO-STP	IMP \$332,816 \$1,043,265	\$0 \$0	\$0 \$0	CON \$0 \$0	CE \$0 \$0	OP \$0 \$0	TOTAL \$332,816 \$1,043,265
-	Butler Cou FED FY 2017	nty, Sedgwic Limits: MPO Area Revenue Source Local	IMP \$332,816	\$0	\$0	CON \$0	CE \$0	OP \$0	TOTAL \$332,816
-	Butler Cou FED FY 2017 2017	Revenue Source Local MPO-STP	IMP \$332,816 \$1,043,265	\$0 \$0	\$0 \$0	CON \$0 \$0	CE \$0 \$0	OP \$0 \$0	TOTAL \$332,816 \$1,043,265

Γ-15-0	05	(Ver 1) 17-00							FEDERA
itle: Tra	nsit: Bus	Purchase (2018)							
ead Age	ncy: Wich	nita Transit	Co	ontact(s): Michelle	e Stroot Wichita	Transit 316352	4808 mstroot@w	ichita.govMiche	elle Stroot Wichit
cope:	Purchase	e 6 new Gillig, low floor, 35-feet, all acces	sible diesel buses	3.				_	
faltion A	ssumption	s: Gillig uses PPI 1413							
ιplain Fι	unding Sou	rce: Wichita Transit will use local Genera	al Obligation Bond	s to match Fede	ral Funds. CMA	Q funds will be	matched at 20%	Sections 5339	and 5307
		funds will be matched at 15%.	Ü						
		.91	01			BU (B. 1.)	,	KDOTID	(A1/A)
rimary M	lode: Tran	sit Project 1	Type: Stand Alon	e		Bike/Ped: \	r	KDOTID): (N/A)
	lode: Tran Sedgwick		lype: Stand Alon	e		Bike/Ped:	ſ	KDOT ID): (N/A)
			IMP	e PE	ROW	CON	CAP	OP	TOTAL
	Sedgwick	County Limits: NA			ROW \$0				,
	Sedgwick FED FY	County Limits: NA Revenue Source	IMP	PE	-	CON	CAP	OP	TOTAL
	Sedgwick FED FY 2018	County Limits: NA Revenue Source FTA 5307	IMP \$0	PE \$0	\$0	CON \$0	CAP \$47,239	OP \$0	TOTAL \$47,239
	Sedgwick FED FY 2018 2018	County Limits: NA Revenue Source FTA 5307 FTA 5339	IMP \$0 \$0	PE \$0 \$0	\$0 \$0	CON \$0 \$0	CAP \$47,239 \$1,009,021	OP \$0 \$0	TOTAL \$47,239 \$1,009,021
	Sedgwick FED FY 2018 2018 2018	County Limits: NA Revenue Source FTA 5307 FTA 5339 Local	IMP \$0 \$0 \$0 \$0	PE \$0 \$0 \$0 \$0	\$0 \$0 \$0	CON \$0 \$0 \$0	CAP \$47,239 \$1,009,021 \$441,171	OP \$0 \$0 \$0 \$0	TOTAL \$47,239 \$1,009,021 \$441,171

WAMPO Project ListingPrinted on Thursday, July 6, 2017 Page 24 of 28

Amendment 17-01 WAMPO Transportation Improvement Program Fiscal Year 2017-2019

44 Projects Listed

e. wichita	Transit Operating							
ad A(02:00 ty:	2/0/inshita Transit	Co	ontact(s): Michelle	Stroot Wichita	Transit 316352	4808 mstroot@	wichita.gov	
cope: Wic	hita Transit operations, including wages a	nd benefits for operate	ors and the cost	of fuel.				
faltion Assur	nptions: NA							
cplain Fundin	ng Source: Federal funds for operating are	matched by local fund	ls at 50%. Local	funds include C	City of Wichita o	eneral funds. W	/T fare revenues.	and other
	WT revenues such as advertisin	•			,	,	, , , , , , , , , , , , , , , , , , , ,	
rimary Mode:		ect Type: Stand Alon	е		Bike/Ped:	١	KDOT ID	: (N/A)
county: Sedo	wick County Limits: NA							
	FY Revenue Source	IMP	PE	ROW	CON	CAP	OP	TOTAL
	17 FTA 5307	\$0	\$0	\$0	\$0	\$0	\$1,750,000	\$1,750,000
201	I/ FIA 550/	ΨΟ	ΨΟ	Ψυ	ΨΟ	ΨΟ		
201 201		\$0	\$0	\$0	\$0	\$0	\$1,750,000	\$1,750,000
	17 Local		* -				\$1,750,000 \$1,500,000	\$1,750,000 \$1,500,000
201	17 Local 18 FTA 5307	\$0	\$0	\$0	\$0	\$0		
201	17 Local 18 FTA 5307	\$0 \$0	\$0 \$0	\$0 \$0	\$0 \$0	\$0 \$0	\$1,500,000	\$1,500,000

WAMPO Project ListingPrinted on Thursday, July 6, 2017

Page 25 of 28

Amendment 17-00 WAMPO Transportation Improvement Program Fiscal Year 2017-2019

44 Projects Listed

	02	(Ver 1) 17-00							FEDERA
le: W	ichita Tran	nsit Other Capital							
ad Ag	2047: 20/ins	tita Transit	С	ontact(s): Michelle	e Stroot Wichita	Transit 316352	4808 mstroot@w	ichita.govMiche	elle Stroot Wichi
	equipme Assumption	icle capital items including, but not limited ent improvements. ns: NA urce: Federal funds for other capital items	·	·	,, ,		, 0,	,	,
		advertising.				Bike/Ped:		KDOT ID	
imary	Mode: Trar	ISIL	Type. Stariu Alui	ie		Dike/Feu.	N	KDOTID	(IN/A)
-	Sedgwick	County Limits: NA		-					
-	Sedgwick FED FY	County Limits: NA Revenue Source	IMP	PE	ROW	CON	CAP	OP	TOTAL
-	Sedgwick	County Limits: NA		-	ROW \$0				
-	Sedgwick FED FY	County Limits: NA Revenue Source	IMP	PE		CON	CAP	OP	TOTAL
-	Sedgwick FED FY 2017	County Limits: NA Revenue Source FTA 5307	IMP \$0	PE \$0	\$0	CON \$0	CAP \$3,600,000	OP \$0	TOTAL \$3,600,000
-	Sedgwick FED FY 2017 2017	County Limits: NA Revenue Source FTA 5307 Local	IMP \$0 \$0	PE \$0 \$0	\$0 \$0	CON \$0 \$0	CAP \$3,600,000 \$900,000	OP \$0 \$0	TOTAL \$3,600,000 \$900,000
_	Sedgwick FED FY 2017 2017 2018	County Limits: NA Revenue Source FTA 5307 Local FTA 5307	IMP \$0 \$0 \$0 \$0	PE \$0 \$0 \$0 \$0 \$0	\$0 \$0 \$0	CON \$0 \$0 \$0	CAP \$3,600,000 \$900,000 \$3,600,000	OP \$0 \$0 \$0 \$0	TOTAL \$3,600,000 \$900,000 \$3,600,000

Γ-17-03	(Ver 1) 17-01							FEDER/
itle: 5310	Operati	ng (2017)							
Lead Agenc	y: Wich	ita Transit	C	contact(s): Michelle	Stroot Wichita	Transit (316)35	2-4808 mstroote	@wichita.gov	
Scope: O	perating	activities for 5310							
nfaltion Ass	sumptions	:							
xplain Fund	ding Sour	ce: 5310 funding is apportioned							
rimary Mod	de: Trans	sit Project Ty	/pe:			Bike/Ped:	I	KDOT ID:	(N/A)
County: Bu	ıtler Cou	nty, Sedgwic Limits: WAMPO Area							
F	ED FY	Revenue Source	IMP	PE	ROW	CON	CAP	OP	TOTAL
	ED FY 2017	Revenue Source FTA 5310	IMP \$0	PE \$0	ROW \$0	CON \$0	CAP \$0	OP \$273,485	TOTAL \$273,485
2					-				-
2	2017	FTA 5310	\$0	\$0	\$0	\$0	\$0	\$273,485	\$273,485

WAMPO Project ListingPrinted on Thursday, July 6, 2017 Page 26 of 28

Amendment 17-01 WAMPO
Transportation Improvement Program Fiscal Year 2017-2019

44 Projects Listed

T-17-04	(Ver	r 1) 17-01							FEDER/
itle: 5310 C	Capital (20	017)							
ead Agency:	: Wichita	Transit	Co	ontact(s): Michelle	e Stroot Wichita	Fransit (316)35	2-4808 mstroot@	wichita.gov	
cope: Ca	apital and	Project Administration projects for 53	10 program				_	_	
faltion Assu	umptions:								
xplain Fundi	ling Source:								
rimary Mode	e: Transit	Project 1	Type:			Bike/Ped:		KDOT ID:	(N/A)
-		Project ' , Sedgwic Limits: WAMPO Area	•			Bike/Ped:		KDOT ID:	(N/A)
ounty: Butle			•	PE	ROW	Bike/Ped:	CAP	KDOT ID:	(N/A)
ounty: Butle	ler County	y, Sedgwic Limits: WAMPO Area	a .	PE \$0	ROW \$0		CAP \$507,899		,
FE 20	ler County ED FY 017	v, Sedgwic Limits: WAMPO Area	IMP		-	CON		OP	TOTAL
County: Butle	ler County ED FY 017	v, Sedgwic Limits: WAMPO Area Revenue Source FTA 5310	IMP \$0	\$0	\$0	CON \$0	\$507,899	OP \$0	TOTAL \$507,899

Т-17-05	(Ver 1) 17-02								FEDER/
itle: Wichit	ta Transit: Section 5	5339 Capital							
ad Agency	: Wichita Transit		C	ontact(s): Michel	lle Stroot Wichita	Transit (316)35	52-4808 mstroot@	wichita.gov	
ope: Se	ection 5339 is eligib	le for bus, bus related and b	us facility purchas	ses. The FFY 2	2017 Section 533	9 funds will be ι	used for bus purcl	hase or farebox	purchase.
altion Assu	umptions:						•		
plain Fund	ding Source:								
rimary Mode	e: Transit	Project 7	Гуре:			Bike/Ped: \	Y	KDOT ID:	: (N/A)
-	e: Transit dgwick County	Project 1 Limits: City of Wichita				Bike/Ped: `	Y	KDOT ID:	: (N/A)
ounty: Sec		•		PE	ROW	Bike/Ped: \CON	CAP	OP KDOT ID:	: (N/A)
ounty: Sec	dgwick County	Limits: City of Wichita	a generally	PE \$0	ROW \$0				,
ounty: Sed	dgwick County ED FY	Limits: City of Wichita	a generally		-	CON	CAP	OP	TOTAL
FE 20	dgwick County ED FY 1017 FTA 5339	Limits: City of Wichita	a generally IMP \$0	\$0	\$0	CON \$0	CAP \$475,042	OP \$0	TOTAL \$475,042

Page 27 of 28

Amendment 17-02 V			
Transportation Im	provement Program	Fiscal Year	2017-2019

44 Projects Listed

WAMPO Project ListingPrinted on Thursday, July 6, 2017

Page 28 of 28